

Hurricane Threats to Hawaii

Climate Change Informational Briefing – January 11, 2024

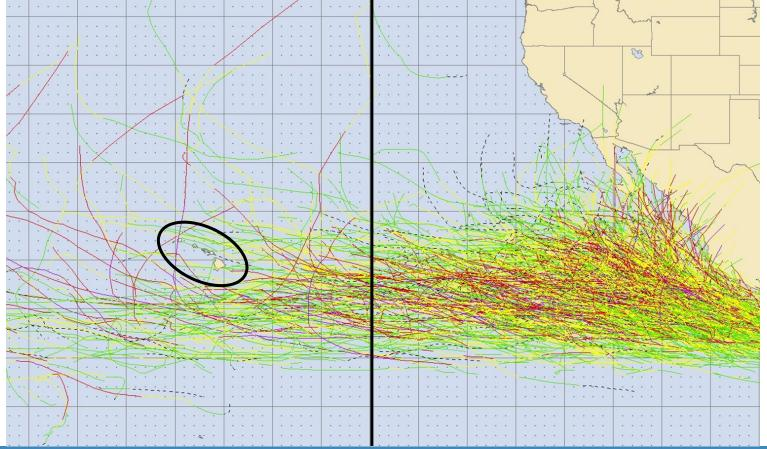
John Bravender, Warning Coordination Meteorologist NOAA/NWS Central Pacific Hurricane Center john.bravender@noaa.gov

Tropical Cyclone Climatology

All tropical cyclone tracks from 1970-2016



Central Pacific Hurricane Center Weather Forecast Office Honolulu, HI



hurricanes.gov/cphc

@NWSHonolulu

Tropical Cyclone Fatalities and Damage in Hawaii



Central Pacific Hurricane Center Weather Forecast Office Honolulu, HI

Hurricanes near Hawaii (1950-2022)



Source: <u>https://coast.noaa.gov/hurricanes/</u> Sample searches: <u>all East Pacific, hurricanes near Hawaii</u> (above)

hurricanes.gov/cphc

@NWSHonolulu

Damaging tropical cyclones:

- Lane 2018: 1 fatality, \$250 million
- Iselle 2014: 1 fatality, \$148 million
- Iniki 1992:
- 7 fatalities,

\$3.1 billion

• Iwa 1982:

2 fatalities, \$312 million

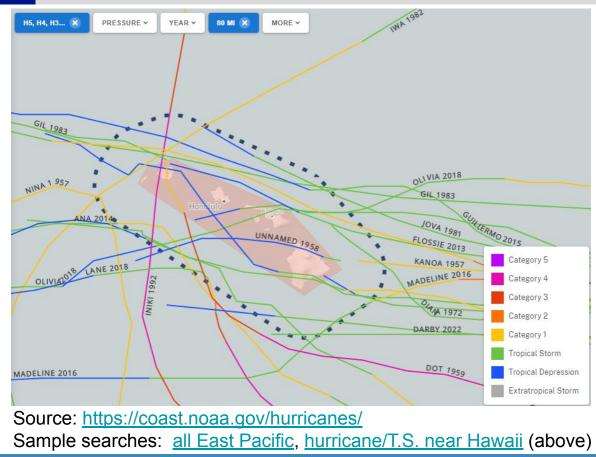
• Dot 1959: \$6 million

26 fatalities since 1950:

- 9 lost at sea
- 6 drown due to rough surf
- 2 drown in freshwater

Tropical Cyclone Fatalities and Damage in Hawaii

Hurricanes/Tropical Storms near Hawaii (1950-2022)



Cer

Central Pacific Hurricane Center Weather Forecast Office Honolulu, HI

Damaging tropical cyclones:

- Lane 2018: 1 fatality, \$250 million
- Iselle 2014: 1 fatality,
- Iniki 1992:
- \$148 million
- 7 fatalities, \$3.1 billion
- lwa 1982:
- 2 fatalities, \$312 million
- Dot 1959: \$6 million

26 fatalities since 1950:

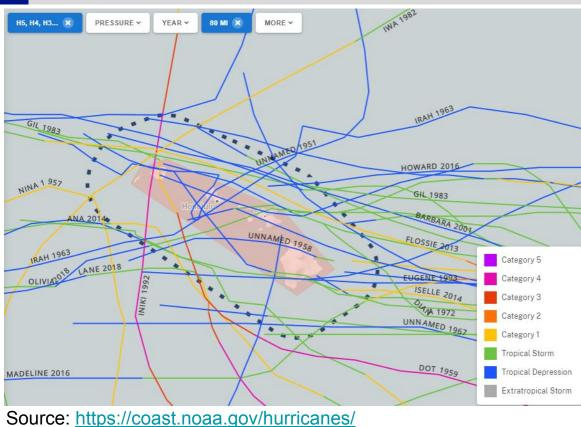
- 9 lost at sea
- 6 drown due to rough surf
- 2 drown in freshwater

hurricanes.gov/cphc

@NWSHonolulu

Tropical Cyclone Fatalities and Damage in Hawaii

Hurricane/Tropical Storm/Depression near Hawaii (1950-2022)



Sample searches: <u>all East Pacific</u>, <u>tropical cyclones near Hawaii</u> (above)

Damaging tropical cyclones:

 Lane 2018: 1 fatality, \$250 million

Central Pacific Hurricane Center

Weather Forecast Office

Honolulu, HI

- Iselle 2014: 1 fatality,
- Iniki 1992:
- \$148 million
- 7 fatalities, \$3.1 billion
- lwa 1982:
- 2 fatalities, \$312 million
- Dot 1959: \$6 million

26 fatalities since 1950:

- 9 lost at sea
- 6 drown due to rough surf
- 2 drown in freshwater

weather.gov/hawaii

hurricanes.gov/cphc

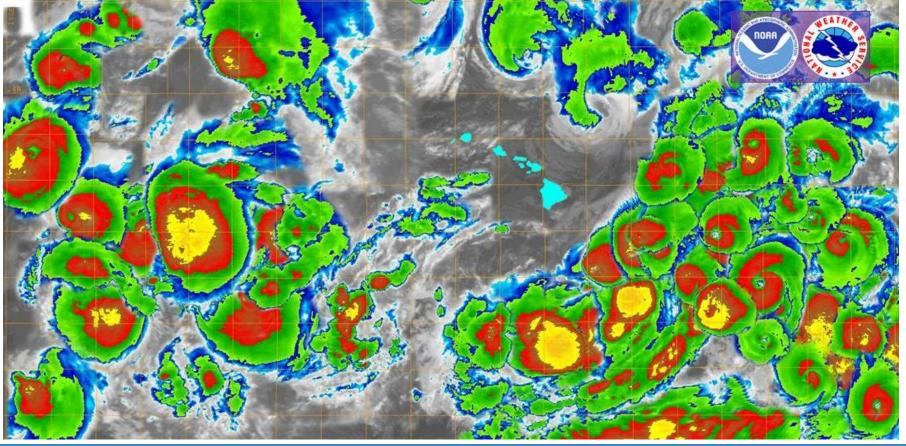
@NWSHonolulu

2015: 16 Tropical Cyclones in the Central Pacific

Record-setting hurricane season (average 4-5 TCs per year)



Central Pacific Hurricane Center Weather Forecast Office Honolulu, HI



hurricanes.gov/cphc

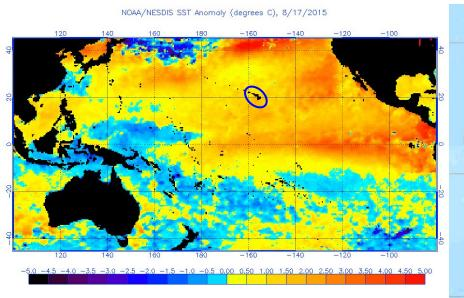
@NWSHonolulu

Impact From a Warmer Ocean

2015: record-setting central Pacific hurricane season



Central Pacific Hurricane Center Weather Forecast Office Honolulu, HI



- Strong El Niño event
- Also warmer than normal through much of the northeast Pacific

Composite wind field of all 16 tropical cyclones from 2015

- Orange: tropical storm (>=39 mph)
- Red: hurricane (>=74 mph)

hurricanes.gov/cphc

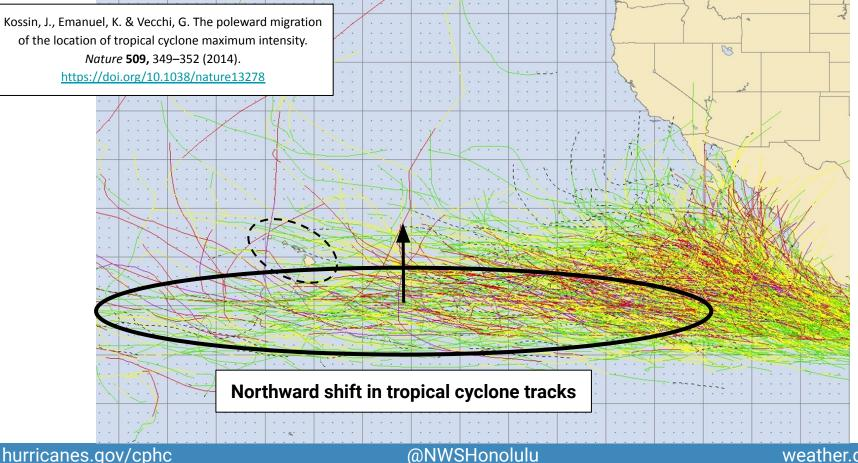
@NWSHonolulu

Impacts of a Warming Ocean

Observed: covering the 31 year period 1982-2012

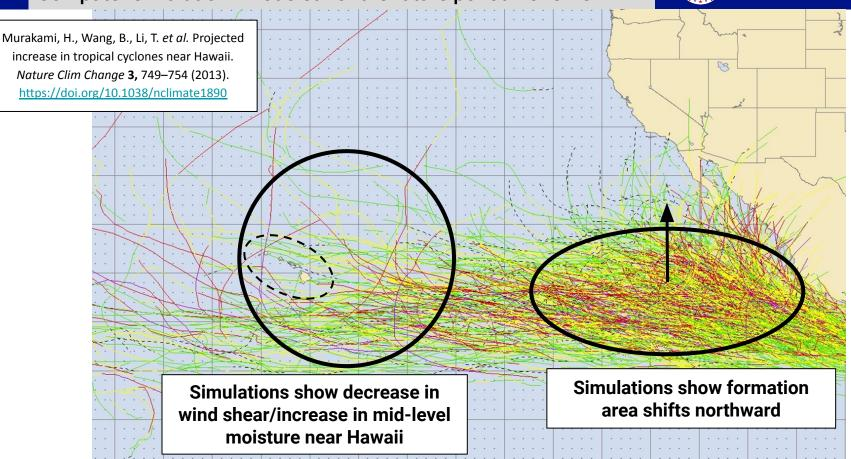


Central Pacific Hurricane Center Weather Forecast Office Honolulu, HI



Impacts of a Warming Ocean

Computer simulation: modeled for the future period 2075-2099



hurricanes.gov/cphc

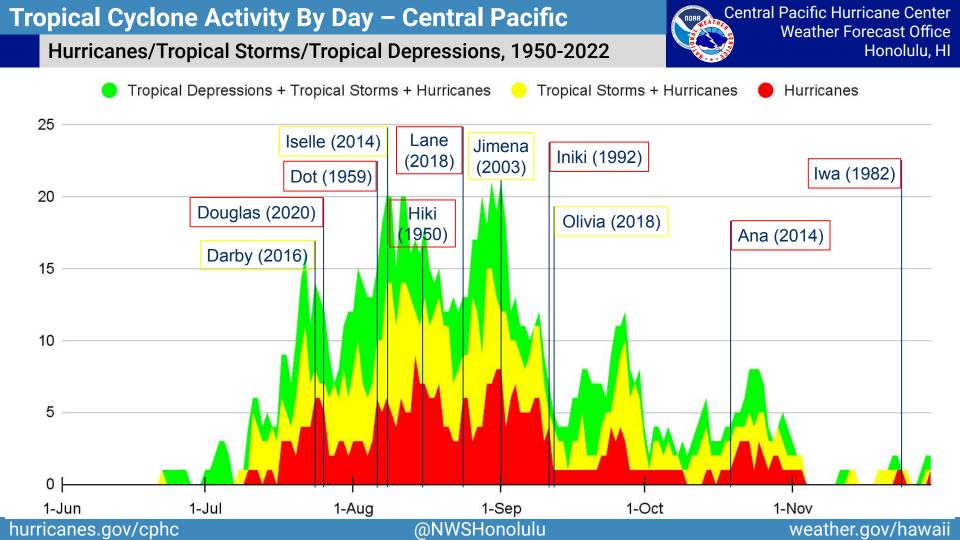
@NWSHonolulu

weather.gov/hawaii

Central Pacific Hurricane Center

Weather Forecast Office

Honolulu, HI



Central Pacific Tropical Cyclone Examples



Central Pacific Hurricane Center Weather Forecast Office Honolulu, HI

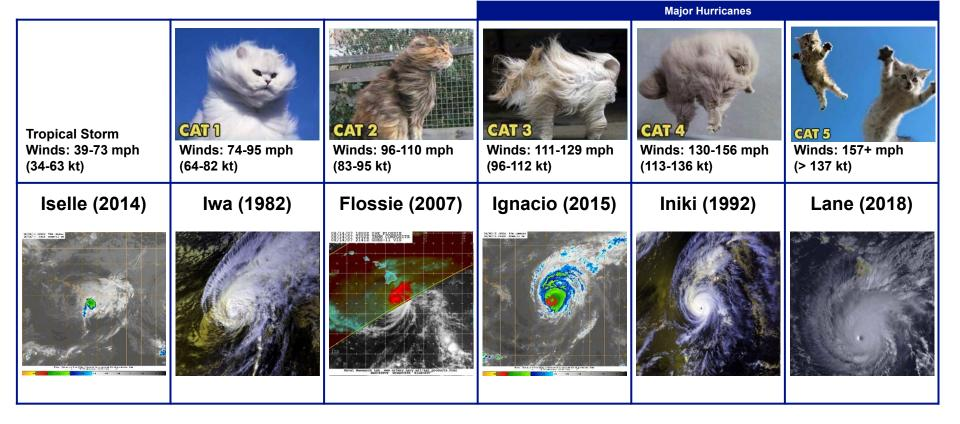
	-		Major Hurricanes		
Tropical Storm Winds: 39-73 mph (34-63 kt)	Category 1 Winds: 74-95 mph (64-82 kt)	Category 2 Winds: 96-110 mph (83-95 kt)	Category 3 Winds: 111-129 mph (96-112 kt)	Category 4 Winds: 130-156 mph (113-136 kt)	Category 5 Winds: 157+ mph (> 137 kt)
lselle (2014)	lwa (1982)	Flossie (2007)	Ignacio (2015)	lniki (1992)	Lane (2018)

- Storm surge is not tied to the Saffir-Simpson Scale
- Storm surge values can vary dramatically by wind speed and category

Central Pacific Tropical Cyclone Examples



Central Pacific Hurricane Center Weather Forecast Office Honolulu, HI



hurricanes.gov/cphc

@NWSHonolulu

Central Pacific Tropical Cyclone Examples



Major Hurricanes

Central Pacific Hurricane Center Weather Forecast Office Honolulu, HI

Tropical Storm Winds: 39-73 mph (34-63 kt)	CAT 1 Winds: 74-95 mph (64-82 kt)	CAT 2 Winds: 96-110 mph (83-95 kt)	CAT 3 Winds: 111-129 mph (96-112 kt)	CAT 4 Winds: 130-156 mph (113-136 kt)	CAT 5 Winds: 157+ mph (> 137 kt)
Shingles, awnings removed from houses and carports incur minor damage. More significant damage to old/weak structures. Tree limbs break and shallow rooted trees may be toppled. Damage to power lines and poles likely will result in power outages that could last several days.	Well-constructed frame homes could have damage to roof, shingles, vinyl siding and gutters. Large branches of trees will snap and shallowly rooted trees may be toppled. Extensive damage to power lines and poles likely will result in power outages that could last several days.	Well-constructed frame homes could sustain major roof and siding damage. Many shallowly rooted trees will be snapped or uprooted and block numerous roads. Near-total power loss is expected with outages that could last from several days to weeks.	Well-built framed homes may incur major damage or removal of roof decking and gable ends. Many trees will be snapped or uprooted, blocking numerous roads. Electricity and water will be unavailable for several days to weeks after the storm passes.	Well-built framed homes can sustain severe damage with loss of most of the roof structure and/or some exterior walls. Most trees will be snapped or uprooted and power poles downed. Fallen trees and power poles will isolate residential areas. Power outages will last weeks to months.	Well-built framed homes can sustain severe damage with loss of most of the roof structure and/or some exterior walls. Most trees will be snapped or uprooted and power poles downed. Fallen trees and power poles will isolate residential areas. Power outages will last weeks to months.

hurricanes.gov/cphc

@NWSHonolulu

Damage increases exponentially as wind speed increases



Central Pacific Hurricane Center Weather Forecast Office Honolulu, HI

			Major Hurricanes		
Tropical Storm Winds: 39-73 mph (34-63 kt)	Category 1 Winds: 74-95 mph (64-82 kt)	Category 2 Winds: 96-110 mph (83-95 kt)	Category 3 Winds: 111-129 mph (96-112 kt)	Category 4 Winds: 130-156 mph (113-136 kt)	Category 5 Winds: 157+ mph (> 137 kt)
Iselle (2014)	lwa (1982)	Flossie (2007)	Ignacio (2015)	lniki (1992)	Lane (2018)
Wind damage multiplier compared to a 75 mph hurricane:	75 mph: 1x 80 mph: 1.6x 85 mph: 2.9x 90 mph: 4.3x 95 mph: 6.6x	100 mph: 10x 105 mph: 15x 110 mph: 21x	115 mph: 30x 120 mph 43x 125 mph: 60x	130 mph: 82x 135 mph: 110x 140 mph: 147x 145 mph: 195x 150 mph: 256x 155 mph: 333x	160 mph: 429x 165 mph: 549x 170 mph: 697x 175 mph: 879x 180 mph: 1101x 185 mph: 1371x
urricanes.gov/cphc @NWSHonolulu weather.gov/hawa					

Protecting Your Property

Hurricane Ike example: building codes, mitigation efforts work



Central Pacific Hurricane Center Weather Forecast Office Honolulu, HI



Image source: https://www.noaa.gov/jetstream/tc-potential

"Good structure, a little luck

Warren Adams insists that there is nothing special about the way the home was constructed. It was built to Galveston County code, he said, which anticipates 130-mile-per-hour winds on the seaward side of the county.

But the elevation may have helped. Adams said he built high, in part, to get a break on flood insurance. The home sits 15 feet above ground."

Source: Houston Chronicle, Sep 26, 2008

hurricanes.gov/cphc

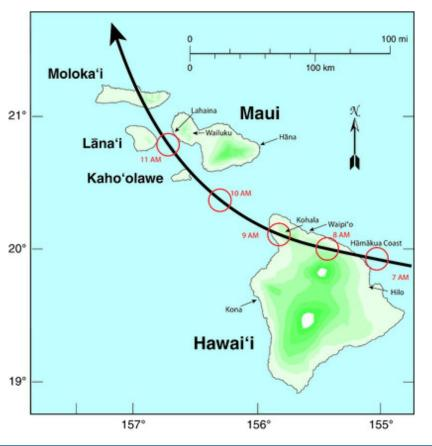
@NWSHonolulu

Kohala Cyclone – August 9, 1871

Track and intensity reconstructed from newspaper accounts



Central Pacific Hurricane Center Weather Forecast Office Honolulu, HI



Category 3 intensity (111 to 129 mph) based on newspaper damage reports, such as:

Waipi'o:

• "There were 28 houses blown clean away and many more partially destroyed. There is hardly a tree or bush of any kind standing in the valley."

Kohala:

 "About 150 houses were blown down. A mango tree was snapped as a pipe stem, just above the surface of the ground. Old solid Kukui trees, which had stood the storms of a score of years were torn up and pitched about like chaff."

> "Hurricane with a History: Hawaiian Newspapers Illuminate an 1871 Storm" https://doi.org/10.1175/BAMS-D-16-0333.1

hurricanes.gov/cphc

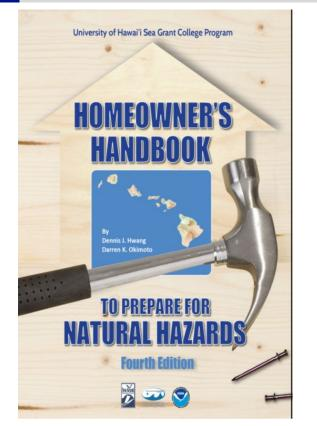
@NWSHonolulu

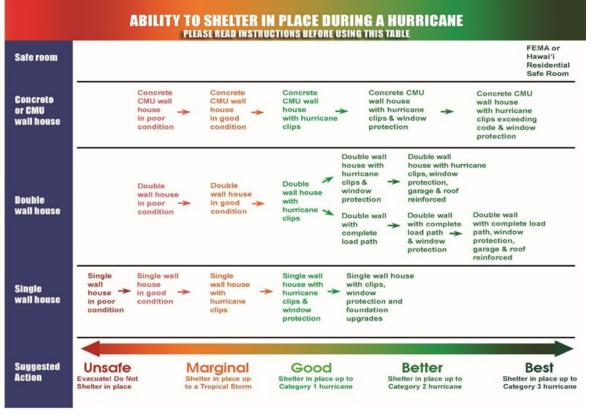
Where Can You Start?

Free publication from UH Sea Grant College Program



Central Pacific Hurricane Center Weather Forecast Office Honolulu, HI





https://seagrant.soest.hawaii.edu/homeowners-handbook-to-prepare-for-natural-hazards/

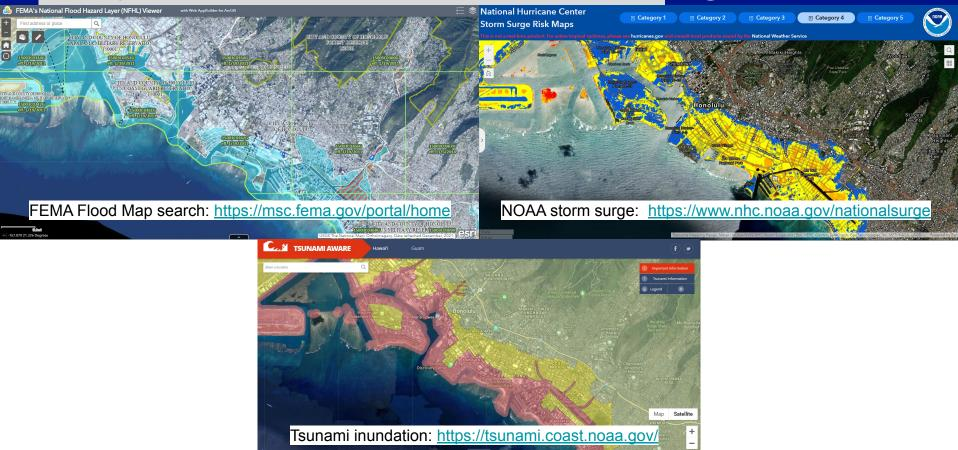
hurricanes.gov/cphc

@NWSHonolulu

Preparedness Information

Flooding: freshwater or saltwater





hurricanes.gov/cphc

@NWSHonolulu

Contact Information

Thank you for your time!



Central Pacific Hurricane Center Weather Forecast Office Honolulu, HI

A QUICK REFERENCE FOR HURRICANE CATEGORIES











oleandmarmalade.co

Any questions?

John Bravender National Weather Service Central Pacific Hurricane Center john.bravender@noaa.gov

hurricanes.gov/cphc

@NWSHonolulu