SYLVIA LUKE



## DEPARTMENT OF BUSINESSEPT. COMM. ECONOMIC DEVELOPMENT & TOURISM

JAMES KUNANE TOKIOKA DIRECTOR

KA 'OIHANA HO'OMOHALA PĀ'OIHANA, 'IMI WAIWAI A HO'OMĀKA'IKA'I

DANE K. WICKER
DEPUTY DIRECTOR

No. 1 Capitol District Building, 250 South Hotel Street, 5th Floor, Honolulu, Hawaii 96813 Mailing Address: P.O. Box 2359, Honolulu, Hawaii 96804 Web site: dbedt.hawaii.gov

Telephone: Fax: (808) 586-2355 (808) 586-2377

DTS 202312110944ME

December 21, 2023

The Honorable Ronald D. Kouchi, President and Members of the Senate Thirty-Second State Legislature State Capitol, Room 409 Honolulu, Hawaii 96813 The Honorable Scott K. Saiki, Speaker and Members of the House of Representatives Thirty-Second State Legislature State Capitol, Room 431 Honolulu, Hawaii 96813

Dear President Kouchi, Speaker Saiki, and Members of the Legislature:

For your information and consideration, I am transmitting a copy of the Department of Business, Economic Development, and Tourism's Coastal Zone Management Annual Report for Fiscal Year 2023, as required by Section 205A-3(4), (7), and (10), Hawaii Revised Statutes. In accordance with Section 93-16, Hawaii Revised Statutes, I am also informing you that the report may be viewed electronically at: <a href="http://dbedt.hawaii.gov/overview/annual-reports-reports-to-the-legislature/">http://dbedt.hawaii.gov/overview/annual-reports-reports-to-the-legislature/</a>.


Sincerely,

Kunane Tokioka

Enclosure

c: Legislative Reference Bureau

# FISCAL YEAR 2023 COASTAL ZONE MANAGEMENT PROGRAM REPORT TO THE THIRTY-SECOND LEGISLATURE REGULAR SESSION OF 2024



#### Prepared by

## OFFICE OF PLANNING AND SUSTAINABLE DEVELOPMENT DEPARTMENT OF BUSINESS, ECONOMIC DEVELOPMENT & TOURISM STATE OF HAWAI'I

This report satisfies Sections 205A-3(4), (7), and (10), Hawai'i Revised Statutes

Honolulu, Hawai'i

December 2023

#### **COASTAL ZONE MANAGEMENT PROGRAM**

Hawai'i Revised Statutes (HRS) Sections 205A-3(4), (7), and (10) requires the preparation of an annual report on the Hawai'i Coastal Zone Management Program for submittal to the Governor and the Legislature. This report describes the CZM Program for the period of July 1, 2022 through June 30, 2023.

Hawai'i's CZM Program was enacted through HRS Chapter 205A, as the State's policy umbrella for facilitating and assuring interrelated and comprehensive coastal resource management. The CZM Program provides a common focus for the design and implementation of allowable land and water uses and activities throughout the State. The CZM Program is primarily funded through a cooperative agreement with the National Oceanic and Atmospheric Administration (NOAA), Office for Coastal Management (OCM). The CZM Program provides guidance and funding to counties to support their administration of the special management area permitting process, prepares and updates the Ocean Resource Management Plan (ORMP), and evaluates federal actions for compliance with the CZM Act.

Unlike single-purpose programs, the CZM Program focuses its work on the complex resource management problems of coastal areas in the part of the State that is under the highest stress. Within a framework of cooperation among federal, state, and local levels, the CZM Program employs a wide variety of regulatory and non-regulatory techniques to address coastal issues and uphold environmental law. Among them are stewardship, planning, permitting, education and outreach, technical assistance to local governments and permit applicants, policy development and implementation, and identification of emerging issues and exploration of solutions.

The CZM Program was established as a state-federal partnership requiring a 1:1 match. The proportionality of state general funds to federal funds has decreased steadily as economic downturns have necessitated budget reductions. However, when economic recovery has occurred general funds have not been restored to the program and diminishes the state's contribution to the partnership thereby placing the program at risk of decertification by NOAA. With new charges to CZM, specifically related to sea level rise adaptation coordination (Act 45, SLH 2020), the state will need to provide additional resources and the staff capacity is needed to ensure appropriate adaptations are incorporated into land use decisions in vulnerable areas.

#### **CZM Program's Major Accomplishments:**

Regulatory and Environmental Compliance

- 28 federal consistency reviews
- 65 environmental reviews
- 4 special management area reviews in the community development districts
- 69 reviews for county SMA consultations

#### **Building Statewide Resilience**

- Continues to administer contractual agreement and manage and lead project for Tsunami Design Zone mapping
- Continue to participate in the State Climate Commission, Sanctuary Advisory Council, NARSC, HISC, CGAPS, SHMF, PacIOOS Governing Council, and AAOTF

Hawai'i Ocean Resources Management Plan 2020 – Implementation

- Completed. The Menu of Coastal Hazard Adaptation Strategies Suitable for Hawai'i Coastlines
- Completed. Final Report and Final StoryMap for The Developing a Scoping Study for a Regional Shoreline Strategy Specific to the State of Hawai'i
- In progress. Updates to ORMP Dashboard Focus Area and Management Priority Metrics
- NOAA Coastal Management Fellowship. The CZM Program continues to support fellow
- Conducted two (2) meetings of the ORMP Coordinated Working Group
- Conducted one (1) joint meeting of the ORMP Council on Ocean Resources and Coordinated Working Group
- Conducted one (1) Action Team meetings focused on ORMP implementation projects

#### CZM – Funded County Collaborations

Supported County of Hawai'i's shoreline management efforts

#### Public Outreach & Awareness

- Continue to support the Marine and Coastal Zone Advocacy Council (MACZAC), the OPSD-CZM public advisory body
- Continue to update and modernize the HICZMP and OPSD webpages, which are linked to the OPSD Facebook and Instagram accounts

#### Coastal Nonpoint Pollution Control Program

 Continue to move forward with 5-Year Work Plan for meeting the outstanding conditions of the conditionally approved CNPCP

#### Administrative

- Continued participation in the State Climate Commission, CRWG, Marine Debris working group, KBRC, GHGSTF, and North Shore Coastal Resilience Working Group
- Equipment upgrades of computer workstations, data storage, and peripheral supplies for general operations and included replacement of uninterruptible work supply (UPS) units, local printers, and hard drive storage

#### Regulatory

The CZM Program conducts a number of regulatory responsibilities for environmental compliance including:

- Federal Consistency review for federal activities or development projects. Additionally, activities requiring a federal permit or license, and activities conducted with federal financial assistance are reviewed to ensure the activities are undertaken to the maximum extent practicable with the state's CZM program.
- Special Management Area reviews. The CZM program is the lead agency for the administration of the SMA. The Program conducts SMA assessments and issues permits in the state community development districts. Outside of the CDD, authority is delegated to the counties. The CZM program coordinates with the County Planning Departments on a monthly basis, provides technical assistance to county planners in their administration of the SMA, and reviews and provides comments on county consultations for SMA permits.
- Monitoring and Compliance. The CZM program reviews and monitors agency activities and decisions through the environmental compliance process to ensure that agencies and decisionmakers are conducting activities that are consistent with the state coastal zone management objectives and policies.


#### **Building Statewide Resilience**

Probabilistic Tsunami Design Zone Mapping for Maui and Kaua'i. The funding of this task (Year 1) supports a portion of the HICZMP staff time to manage the development and subsequent adaptation of comprehensive high resolution probabilistic Tsunami Design Zone maps for the State of Hawai'i that will be used in the upcoming International Building Codes 2021 and 2024/ American Society of Civil Engineers (ASCE) 7-2022, Chapter 6 standard that will include tsunami loads and effects. HICZMP procured services through a Request for Proposals for Year 3, Phase II of the Tsunami Design Zone mapping project, which covers Phase II of the islands of Maui and Kaua'i. During this reporting period, the contractor presented to the ASCE tsunami loads and effects committee on February 16, 2023, and a virtual technical meeting for the Island of Kaua'i was held on March 3, 2023.

#### Hawai'i Ocean Resources Management Plan 2020 – Implementation

The Hawai'i Ocean Resources Management Plan is a comprehensive statewide plan intended to collaborate amongst agencies with land and water resources responsibilities to address management gaps that are inadequately or not addressed. The OPSD serves as the lead agency for the coordination of the implementation of the Plan and is tasked to update it periodically. The 2020 ORMP prioritizes its actions by identifying three (3) focus areas. Activities and implementation updates are below.

Further information about the most recent version of the Plan can be found on the OPSD website (<u>link</u>). Similar resources will be developed as implementation progresses.



Focus Area 1: Coastal Hazards and Development

Coastal Hazards Strategy. The Menu of Coastal Hazard Adaptation Strategies Suitable for Hawai'i Coastlines project was completed November 2022. This project's objective was to create an informational resource highlighting the range of potential coastal adaptation strategies appropriate for Hawai'i. Strategies spanned from gray to green infrastructure and are implementable at parcel to regional level scales. Information for each strategy includes pros and cons, relative cost, ideal siting, relevant regulatory agencies. The deliverables include a StoryMap, Adaptation Strategy Info Cards (PDFs), and interactive map found here: (link)

The Developing a Scoping Study for a Regional Shoreline Strategy Specific to the State of Hawai'i project was completed in February 2023. This scoping study was an exploratory step towards a regional shoreline management strategy for the State of Hawai'i and resulted in a proposed methodology for delineating shoreline regions for the purpose of facilitating planning and management decisions that consider how environmental factors interact with the natural and built environment.

Coastal Management Fellow (2 years). The CZM Program is one (1) of nine (9) applicants that was selected for placement of a 2-year coastal management fellow for 2022-2024. The fellow will focus on a project to Develop a Statewide Profile for Communities Most Vulnerable to Coastal Hazards. Expected outcomes will support the development of knowledge and resources to better understand who and where vulnerable frontline communities are that may require the most support to adapt to coastal hazards.

This will facilitate the state to be responsive to the federal administration's commitment to diversity and equality, and to improve the understanding between the need for sea 7 level rise adaptation and the impacts on socioeconomic perspectives. The fellow will have completed a master's or other advanced degree at an accredited U.S. University and will work within the CZM Program from 2022-2024. The CZM program's share for this program is \$7,500/year.

ACT 178, SLH 2021 Relating to Sea Level Rise Adaptation. In the 2021 legislative session, the OPSD was mandated to coordinate with state agencies with facilities management responsibilities to identify state facilities vulnerable to sea level rise and other natural hazards and identify mitigation and adaptation strategies for vulnerable facilities. In the Legislature's annual budget, HICZMP received \$400,000 to continue to carry out its charge from Act 178, SLH 2021 and to facilitate the development of a standardized method for conducting sea level rise vulnerability assessments for state managed facilities. A CZM Student Intern is assisting HICZMP staff with refining the state facilities dataset to produce an updated version of the sea level exposure assessment.

Please see Appendix A for the 2022 Act 178 report to the Legislature.

#### Focus Area 2: Reduction of Land-Based Pollution

 Managing nonpoint-source pollution is a particularly complicated matter with many agencies with direct and indirect responsibilities to mitigate impacts to protect the nearshore environment. HICZMP staff continue to identify and understand management gaps and the nonpoint source pollution regulatory framework in Hawai'i in order to progress ORMP implementation through landbased pollution reduction projects.

Focus Area 3: Marine Ecosystems

 The CZM Program continues to work in conjunction with the DLNR-DAR to identify projects that will improve the Divisions' ability to manage the State's nearshore resources.

#### **CZM-funded County Collaborations**

CZM funds support the implementation of county workplans for their portions of the administration of the SMA and shoreline setbacks in compliance with HRS Chapter 205A. Occasionally, the CZM program has encouraged the counties to establish projects to improve upon their management activities for consistency with CZM law.

County of Hawai'i's Shoreline Pursuit Project. Phase 4 and Phase 5 contract, initiated in May 2022, focuses on enhanced imaging processing for priority coastal areas. Phase 5 specifically involves change detection analysis, shoreline typology classifications, and sea level rise inundation modeling for documented Hawai'i Island coastal priority areas. The contractor, during the reporting period, continued data processing, analysis, and modeling while also drafting scopes for Phases 6 and 7. Phase 6 will continue digital surface creation and refine shoreline delineation methods, while Phase 7 addresses amendments to County Flood Code, grading and grubbing ordinance, and SMA-related Rules to support coastal management objectives into 2023/2024.

#### **Coastal Nonpoint Control Program**

Hawai`i's federally mandated Coastal Nonpoint Pollution Control Program (CNPCP) is administered jointly by the Hawai`i CZM Program and state DOH PRC Program. The CNPCP-established management measures are the best available, economically achievable practices or combinations of practices that can be used to address nonpoint source pollution. The management measures are designed to control runoff from six main sources: forestry, agriculture, urban areas, marinas, hydromodification, and wetland and vegetated shorelines, or riparian areas. These measures are backed by enforceable state policies and actions that will ensure implementation of the program.

#### **Public Outreach and Awareness**


The Marine and Coastal Zone Advocacy Council (MACZAC) serves as the OPSD public advisory body to the CZM Program and consists of 13 volunteer members statewide with a representation from a diverse number of interests. The MACZAC has met 3 (three) public meetings on August 26, 2022; December 2, 2022; and April 26, 2023. Two MACZAC members attended the 2022 Hawai'i Congress of Planning Officials conference, held September 14-16, 2022 in Po'ipū, Kaua'i. A virtual MACZAC Permitted Interaction Group Meeting was held on November 22, 2022 and April 10, 2023. The MACZAC Administrative Assistant also coordinates monthly meetings between the Chair, the Vice Chair, and the CZM Program Manager to ensure that consistent communication between quarterly meetings is maintained.

## Appendix A 2022 Act 178, SLH 2021 report to the Legislature

# ACT 178, SLH 2021: RELATING TO SEA LEVEL RISE ADAPTATION

#### 2022 Annual Report

Report to the Thirty-Second Legislature Regular Session of 2023



Prepared pursuant to Act 178, Session Laws of Hawaii 2021

by

Office of Planning and Sustainable Development

Department of Business, Economic Development and Tourism

State of Hawaii

December 2022

#### Table of Contents

List of Acronyms		2
1.2 Hawai'i CZM Program		3
2. Phased Approach		4
2.1 2021 Accomplishments		4
3. 2022 Activities and Accomplishm	nents	4
3.1 2021 Annual Report Briefings fo	or Legislators	4
3.2 Literature Review of Approache	es to Conducting Sea Level Rise Vulnerability Assessments	5
3.3 Act 178 Action Team Meeting		7
3.4 Concurrent Initiatives & Meetir	ngs with Stakeholders	9
3.5 Additional Data Refinement		10
4. Recommendations & Next Steps		11
4.1 Standardized Process for Condu	ucting Vulnerability Assessments	11
4.2 Identified Needs		12

#### List of Acronyms

AGR DEPARTMENT OF AGRICULTURE

B&F DEPARTMENT OF BUDGET AND FINANCE

DAGS DEPARTMENT OF ACCOUNTING AND GENERAL SERVICES

DBEDT DEPARTMENT OF BUSINESS, ECONOMIC DEVELOPMENT, AND TOURISM

DHHL DEPARTMENT OF HAWAIIAN HOME LANDS

DHS DEPARTMENT OF HUMAN SERVICES

DLNR DEPARTMENT OF LAND AND NATURAL RESOURCES

DLNR-DAR DEPARTMENT OF LAND AND NATURAL RESOURCES - DIVISION OF AQUATIC RESOURCES DLNR-DOBOR DEPARTMENT OF LAND AND NATURAL RESOURCES - DIVISION OF BOATING AND OCEAN

RECREATION

DLNR-DOFAW DEPARTMENT OF LAND AND NATURAL RESOURCES - DIVISION OF FORESTRY AND

WILDLIFE

DLNR-OCCL DEPARTMENT OF LAND AND NATURAL RESOURCES - OFFICE OF CONSERVATION AND

**COASTAL LANDS** 

DOD DEPARTMENT OF DEFENSE

DOE DEPARTMENT OF EDUCATION

DOE-HSPLS DEPARTMENT OF EDUCATION – HAWAI'I STATE PUBLIC LIBRARY SYSTEM

DOH DEPARTMENT OF HEALTH

DOT DEPARTMENT OF TRANSPORTATION
GIS GEOGRAPHIC INFORMATION SYSTEM
HHSC HAWAI'I HEALTH SYSTEM CORPORATION

HI-EMA HAWAI'I EMERGENCY MANAGEMENT AGENCY

JUD HAWAI'I STATE JUDICIARY

KCCC KAUA'I COUNTY CORRECTIONAL CENTER

NOAA NATIONAL OCEAN AND ATMOSPHERIC ADMINISTRATION

OHA OFFICE OF HAWAIIAN AFFAIRS

OPSD OFFICE OF PLANNING AND SUSTAINABLE DEVELOPMENT

OPSD-CZM OFFICE OF PLANNING AND SUSTAINABLE DEVELOPMENT – COASTAL ZONE

MANAGEMENT PROGRAM

ORMP HAWAI'I OCEAN RESOURCES MANAGEMENT PLAN

PLTIS PUBLIC LAND TRUST INFORMATION SYSTEM

PSD DEPARTMENT OF PUBLIC SAFETY

RCUH RESEARCH CORPORATION OF THE UNIVERSITY OF HAWAI'I

SBAM STATE BUILDING ASSET MANAGEMENT DATABASE

SLH SESSION LAWS OF HAWAI'I
SLR-XA SEA LEVEL RISE EXPOSURE AREA
UH UNIVERSITY OF HAWAI'I SYSTEM

#### 1. Introduction

This report describes the Office of Planning and Sustainable Development (OPSD)'s activities and progress related to the implementation of Act 178, Session Laws of Hawai'i (SLH) 2021, Relating to Sea Level Rise Adaptation. In addition to the activities and progress to-date, this report includes a discussion on the findings of a literature review on approaches to conducting vulnerability assessments, recommended strategies for the State, and related next steps.

This annual report fulfills the requirement in Act 178, SLH 2021 for the Office of Planning and Sustainable Development to report annually to the Governor, the Legislature, and the Hawai'i Climate Change Mitigation and Adaptation Commission regarding vulnerability and mitigation assessment for state facilities and progress in implementing sea level rise adaptation in future plans, programs, and capital improvement needs and decisions.

#### 1.1 Act Summary

The State's Thirty-First Legislature recognized that climate change and sea level rise "pose significant, dangerous, and imminent threats to the State's social and economic well-being, public safety, nature and environment, cultural resources, property, infrastructure, and government functions and will likely have a disproportionate impact on low-income and otherwise vulnerable communities." Act 178 was passed in order to begin the long-term planning needed to effectively address climate impacts.

The purpose of this Act is to:

- (1) Require the OPSD, in coordination with state agencies with operational responsibilities over state facilities, to:
  - a. Identify existing and planned facilities that are vulnerable to sea level rise, flooding impacts, and natural hazards;
  - b. Assess options to mitigate the impacts of sea level rise to those facilities; and
  - c. Submit annual reports to the Governor, Legislature, and the Hawai'i Climate Change Mitigation and Adaptation Commission regarding vulnerability and mitigation assessments for state facilities and progress toward implementing sea level rise adaptation in future plans, programs, and capital improvement needs and decisions.
- (2) Update and reaffirm the role of the OPSD to coordinate climate change adaptation and sea level rise adaptation among all state agencies to improve the interagency coordination of these activities; and
- (3) Amend the Hawai'i State Planning Act to include sustainable development, climate change adaptation, and sea level rise adaption as objectives for facility systems.

#### 1.2 Hawai'i CZM Program

Within the OPSD, the Coastal Zone Management Program (OPSD-CZM) has been charged with coordinating the objectives for Act 178. This aligns with the OPSD-CZM's role as the lead coordinating entity for the implementation of the 2020 Hawai'i Ocean Resources Management Plan: Collaborative Coastal Zone Management from Mauka to Makai (ORMP), that similarly identifies the need to inventory and analyze critical facility assets threatened by chronic and episodic coastal hazards and future sea level rise projections.

#### 2. Phased Approach

Adaptation planning takes place over decades and is constantly evolving as conditions change and progress. In order to move towards statewide, coordinated action, OPSD-CZM has identified an approach which includes three phases of implementation.



#### 2.1 2021 Accomplishments

In 2021, the first year of the initiative, the OPSD-CZM completed the following tasks under Phase 1 of the implementation approach:

- <u>State Facilities Inventory</u>: OPSD-CZM created a GIS layer identifying the physical locations of all facilities owned and managed by the state. Pursuant to the Act language, this initiative focuses on state-operated facilities (i.e., buildings). For further details, refer to Section 5.2: Out-of-Scope Assets in the 2021 Annual Report.
- <u>Sea Level Rise Exposure Assessment</u>: OPSD-CZM conducted an analysis to identify which state owned and managed facilities were located within various sea level rise scenarios.
- <u>StoryMap webpage</u>: OPSD-CZM created an online resource to share activities and findings with the public. (LINK)
- <u>Recommendations</u>: OPSD-CZM provided recommendations on next steps to facilitate in-depth, localized vulnerability assessments.

The complete 2021 Annual Report can be found at this link.

#### 3. 2022 Activities and Accomplishments

In 2022, the OPSD-CZM moved into Phase 2 and completed the first steps towards implementing the recommendations made in the 2021 Annual Report. The following sections outline the completed activities-to-date.

#### 3.1 2021 Annual Report Briefings for Legislators

In January, after the submission of the 2021 Annual Report, the OPSD-CZM reached out to chairs of the Senate and House Committees on Water and Land to provide a briefing on the key findings of the sea

level rise exposure assessment. Briefings were provided to Senator Lorraine Inouye, Senator Gil Keith-Agaran, and Representative David Tarnas. Main themes brought up during discussion were costs of implementing adaptation strategies, process for prioritizing projects, and incorporating sea level rise projections into planning, especially for future Capital Improvement Projects (CIP).

## 3.2 Literature Review of Approaches to Conducting Sea Level Rise Vulnerability Assessments

In response to the main recommendation from the 2021 Annual Report – conduct detailed and localized vulnerability assessments of those state facilities identified in the sea level rise exposure assessment – the OPSD-CZM conducted a literature review to better understand the range of mechanisms with which to assess sea level rise vulnerability. Information was gathered through desktop research, as well as through solicitation to the Coastal States Organization network requesting examples of sea level rise adaptation guidance being used in other coastal states and municipalities.

The OPSD-CZM evaluated guidance documents and tools from 11 different coastal states and municipalities. Amongst the reviewed documents, there was a wide variation in approaches that spanned the spectrum from broad recommendations and best practices to the development of standardized procedures with specific templates. The following are selected examples to represent the range of strategies being used by other coastal states.

#### Georgia – Coastal Resiliency Guide (2020)

This strategy falls on the "broad recommendations" end of the spectrum as it provides broad recommendations for a broad range of assets. Published by the Georgia Department of Natural Resources, the Coastal Resiliency Guide supports local government and communities by increasing coastal resiliency. This guidance does not focus on any specific type of asset and is part of a larger initiative to build resiliency through policies and practices that generally focus on natural systems and environmental services. The guidance includes descriptions of the various coastal hazards that should be considered when assessing vulnerability and provides links to online tools for mapping and sea level rise projections. Since this document has a wide application, the guidance and recommendations are broad and focus on general best practices. Some of the more specific recommendations include using a 30-year planning horizon, using NOAA's 2017 "intermediate" sea level rise projection scenario, and developing for a higher standard of safety for critical infrastructure (i.e., planning for outcomes associated with high-consequence, low-probability situations).

#### California – State of California Sea Level Rise Guidance (2018)

This strategy is in the *middle of the spectrum*. California has several sea level adaptation-related guidance documents, but OPSD-CZM chose to highlight this 2018 document because it includes different elements not used in other examples. This guidance provides a science-based methodology for state and local governments to analyze and assess sea level rise vulnerabilities and incorporate risk into planning, permitting, and investment decisions. **Figure 1** below, "Risk Analysis and Decision Framework," presents a step-by-step approach to assessing risk. Each step includes guiding questions, considerations, and recommended data sets to use when completing that portion of the framework. Additionally, this guidance includes "Preferred Coastal Adaptations." This section outlines eight principles that should be

used when choosing an adaptation approach. Principles include prioritizing social equity, prioritizing protection of coastal habitats and public access, including adaptive planning, etc.


Figure 1: California's "Risk Analysis and Decision Framework"



#### City of San Francisco – Guidance for Incorporating Sea Level Rise into Capital Planning (2020)

The City of San Francisco's Guidance for Incorporating Sea Level Rise into Capital Planning is one of the more *specific approaches* found in the literature review. This guidance and associated checklist were created by the City of San Francisco's Office of Resilience and Capital Planning. City departments responsible for proposed projects within the designated "zone of vulnerability" (identified areas at risk of inundation during sea level rise plus a 100-year storm by 2100) are required to address adaptive capacity by completing the sea level rise checklist. It must be submitted to and approved by the City Engineer in advance of project authorization or funding. To assist with completing the checklist, all necessary data, tools, and formulas are provided, as well as training sessions and documents. While the checklists are used to assess individual projects, the standardized format and questions allow for comparison and prioritization amongst several projects. The guidance provides directions on how to set up a vulnerability matrix to score and compare several projects. One of the goals of creating this standardized approach was to allow for increased potential for seamless collaboration and integration across all city agencies. See **Figure 2**, below.

**Figure 2**: An excerpt from the checklist used in the City of San Francisco's Guidance for Incorporating Sea Level Rise into Capital Planning (2020)



Additional information on other selected examples studied in the literature review can be found HERE

#### OPSD-CZM has identified three main takeaways:

- 1. Many of the elements included in the **broader guidance documents already exist in Hawai'i**, for example the 2017 Hawai'i Sea Level Rise Vulnerability & Adaptation Report, the Climate Change Priority Guidelines (HRS§226-109), etc.
- 2. A **standardized template approach encourages a statewide aligned effort** and could facilitate a process **for prioritizing projects** within and across agencies within Capital Improvement Programs.
- 3. If there were a state-recognized assessment procedure, completed assessments could be used as **supporting documentation for CIP funding.**

#### 3.3 Act 178 Action Team Meeting

The OPSD-CZM hosted an Act 178 Action Team virtual meeting on March 30, 2022. 29 individuals representing 15 different agencies participated (see **Table 1** for list of attending agencies/departments).

The meeting agenda included a presentation summarizing the 2021 Annual Report and sea level rise exposure assessment findings, an overview of the literature review, a facilitated discussion seeking comments and feedback on the literature review findings and applicability of various approaches to Hawaii, and a presentation from HDOT-Highways on their Climate Adaptation Action Plan.

Table 1: March 30, 2022, Act 178 Action Team Meeting Attendees

Department/Agency			
DBEDT, Office of Planning & Sustainable Dev (host)	Dept of Land and Natural Resources		
Dept of Accounting and General Services	Dept of Public Safety		
Dept of Business, Economic Development & Tourism	Dept of Transportation		
Dept of Defense, Hawaii Emergency Management Agency	Hawai'i Health Systems Corp.		
Dept of Education	Hawaiʻi State Judiciary		
Dept of Hawaiian Home Lands	Office of Hawaiian Affairs		
Dept of Health	University of Hawai'i		
Dept of Human Services			

The Action Team provided feedback on the project direction and implementation. The following are the main themes and observations that were brought up in discussion:

- Need for a coordinated approach: Many agencies expressed interest in conducting vulnerability
  assessments, and a few reported that they are taking action. However, agencies are at various
  stages in the process and, without State guidance, are utilizing various approaches. Some of the
  agencies that expressed interest, but have not yet taken action, identify lack of capacity as an
  obstacle.
- Support for a specific template/procedure with flexibility: Action Team members liked the consistency of a standardized approach but would also like flexibility to be able to address large areas at once (i.e., master permitting for all projects of a similar type within a host park). There were questions about who would be responsible for implementing and enforcing a vulnerability assessment strategy. It was suggested that any sea level rise vulnerability assessment be integrated into already existing processes, such as Environmental Impact Statements (EIS).
- Adaptation for existing facilities: Some existing state facilities have low capacities for adaptation (example: airport runways). It was suggested that separate strategies may be necessary for new structures and existing facilities.
- Expanding the assessment to cover more types of hazards: As written, the Act 178, SLH 2021 scope includes an assessment of "facilities that are vulnerable to sea level rise, flooding impacts, and natural hazards."
- <u>Need for comprehensive planning:</u> The functions of state facilities are interconnected with private and county-managed services (i.e., telecommunications, wastewater treatment, etc.), therefore it is necessary to look at vulnerabilities and adaptation for public and private development comprehensively.

#### 3.4 Concurrent Initiatives & Meetings with Stakeholders

In addition to a literature review, the OPSD-CZM also conducted one-on-one meetings with key stakeholders and agency partners to better understand concurrent initiatives and ensure that any future activities under Act 178 are aligned with partner agency goals.

#### Hawai'i Emergency Management Agency (HI-EMA)

HI-EMA is currently in the process of completing the 2023 update to the State Multi-Hazard Mitigation Plan. New FEMA policies require that climate change impacts be included in updated state plans. Collaboration and alignment with HI-EMA on this Hazard Mitigation Plan update can begin to address the Action Team feedback of expanding the Act 178 assessment to include more hazard types. The updated plan will include exposure assessments for a wide range of hazards, including wildfire, high wind storms, tsunami, etc.

One of the secondary needs identified by OPSD-CZM in Phase 1 was the development of a standardized state asset management database. Currently, each agency has, to an extent, their own facilities inventory; however, there is not one complete statewide database. The DAGS' State Building Asset Management Database (SBAM) does capture statewide facilities; however, due to it being voluntary self-reporting, agencies report different information, and many fields are left blank. HI-EMA has also expressed interest in developing a state asset management system that would allow for agencies to track mitigation and adaptation projects across the state. HI-EMA is familiar with a platform that could be a potential tool to address this issue, if funding were available.

### Assessing Vulnerability of Non-Facility Assets: Department of Land and Natural Resources (DLNR), Department of Hawaiian Home Lands (DHHL) and County Parks Departments

One of the main concerns of DLNR is the need to adapt the State's non-facility assets, such as natural parks and state beaches as they are part of the public trust. DLNR is seeking funding to develop a screening tool that would assess the vulnerability of non-facility assets to sea level rise and coastal hazards. Non-facility assets include public trust resources, wetlands and dune areas, state park lands, and ecologic and cultural resources. If funded, this project would supplement and be complementary to any work being done under the Act 178 initiative as it would address assets outside the current scope of the Act.

Department of Hawaiian Home Lands (DHHL) has expressed a similar concern about its public trust resources, including encumbered and unencumbered lands with wetlands and dunes, community use areas, cultural resources, drainage systems for homestead areas, etc.

At the County level, Maui County's Department of Parks and Recreation conducted a Beach Vulnerability and Adaptation Study. This study assessed the vulnerability of 65 County beach parks and facilities to flooding and land loss due to sea level rise and other coastal hazards, as well as identified adaptation strategies to address these threats. An associated *Adaptation and Mapping Tool* provides interactive data on the vulnerability of County beach parks. (LINK)

#### <u>Department of Transportation (DOT) – Harbors Division</u>

One of the sea level rise adaptation strategies being considered for the harbor includes raising structures, which would require the raising of storm drain outfalls. As a gravity-powered system, raising the outfall point could have system-wide impacts. Currently, DOT Harbors has GIS data for the locations of the facilities (building footprints), as well as subterranean infrastructure (wastewater systems, storm

drain, etc.) located within their properties. DOT Harbors is interested in understanding who is upstream of their facilities and connectivity of users to storm drain systems that run under harbor lands and drain into harbor waters to better understand the potential impacts of raising storm drain outfalls. DOT Harbors is in conversation with OPSD-CZM and HI-EMA to pursue a US Army Corps of Engineers Planning Assistance to the States (PAS) funding opportunity. The proposal would be to provide OPSD-CZM an opportunity to expand its ability to coordinate with other agencies like DOT Harbors with a more standardized, consistent, and more efficient approach by referring to DOT Harbors' GIS as a potential model to emulate. If funded, this initiative would support work being done under Act 178, SLH 2021 as well as address assets, such as storm drains, that are outside the current scope of "state facilities."

#### Environmental Review Program (OPSD-ERP)

One of the Action Team suggestions was to incorporate any vulnerability assessment process into an already existing process, such as the Environmental Impact Statements (EIS) HRS Chapter 343. Act 17, SLH 2018 required OPSD-ERP to "adopt and maintain rules pursuant to Chapter 91, Hawaii Revised Statutes, requiring all environmental assessments and environmental impact statements prepared pursuant to Chapter 343, Hawaii Revised Statutes, whether in draft or final form, to include consideration of sea level rise based upon the best available scientific data regarding sea level rise." However, the level of detail to which sea level rise vulnerability is discussed is not specified and can vary based on who is preparing the Environmental Assessment/Environmental Impact Statement (EA/EIS). Discussion and engagement with the ERP and Environmental Advisory Council should be included in further explorations of developing a standardized vulnerability assessment process.

#### City & County of Honolulu, Department of Design and Construction (DDC)

City & County of Honolulu's DDC is in the process of developing a set of guidelines for incorporating sea level rise adaptation and mitigation into the City & County of Honolulu's capital projects. DDC is proposing an approach based off the New York City model (see Lit Review attachment, in **Section 3.2**) which is similar to the San Francisco model in its use of a specified procedure and template. DDC is developing a screening tool, checklist, and design guidelines which will guide project managers from the pre-planning stage, to a project's inception, and into implementation. The developed guidelines will be highly recommended for city-wide application. As acknowledged in Action Team discussions, the functioning of state facilities is interconnected with the functioning of county facilities. It is important to make sure that state and county approaches to assessing vulnerability are coordinated.

#### 3.5 Additional Data Refinement

Since the completion of the exposure assessment in 2021, the OPSD-CZM has continued to seek ways to refine and improve the data.

#### Department of Education (DOE) updated data

The DOE's Office of Facilities and Operations has developed its own internal facilities tracking system, which includes a map of schools. The spatial data includes school location, building footprints, parking lot facility locations, and outdoor recreation areas. This information will be integrated with the OPSD-CZM's facility inventory to create a more detailed dataset.

#### Building footprints for all state facilities

In the 2021 exposure assessment, facilities were represented as points with a 200-foot buffer. In order to refine and improve the facilities inventory data, the OPSD-CZM is in the process of converting facilities point data into building footprints. The OPSD-CZM is working with county GIS programs to incorporate already existing building footprint data, as well as create building footprint data layers for areas where that information is not currently available. Once completed, the exposure assessment will be rerun using the more detailed building footprint location information.

#### 4. Recommendations & Next Steps

As described in Section 2 (Phased Approach), this initiative is an on-going and dynamic process. Additionally, the process of adaptation is inherently continuous as conditions change and understanding evolves. With the completion of the literature review and stakeholder meetings, OPSD-CZM is looking towards the next steps in continuing to carry out its charge from Act 178, SLH 2021.

#### 4.1 Standardized Process for Conducting Vulnerability Assessments

As noted in the recommendations from the 2021 Annual Report, facility-specific vulnerability assessments are needed to better understand the risks and adaptative capacity of facilities identified in the exposure assessment, as well as to prioritize adaptation projects. Currently, many state departments/agencies with facilities management responsibilities have expressed interest in conducting vulnerability assessments and some have begun to develop strategies; however, departments/agencies are at various stages and, without State approved or vetted application of sea level rise adaptation for State facilities, departments/agencies are using various approaches with inconsistent application. Lack of a standardized approach and staff capacity makes it challenging to ensure that the State is moving forward in a coordinated and focused effort. In the long term, it will be difficult to equitably prioritize projects across the state if each department/agency is using a different method and metrics for conducting vulnerability assessments.

Based off the literature review findings and conversations with the Action Team and key stakeholders, OPSD-CZM recommends pursuing the development of standardized approach to conducting vulnerability assessments for state facilities. As many general guidance documents outlining best practices already exist in Hawai'i, the development of a vulnerability assessment process and a standardized checklist would provide state departments/agencies with actionable guidance to facilitate the prioritization of sea level rise adaptation needs within their asset portfolios. A standardized approach encourages an alignment of efforts statewide, and could create a system for prioritizing projects within and across agencies. Additionally, if there were a state-recognized assessment procedure, completed assessments could be used as supporting documentation for CIP funding.

The creation of a standardized approach to conducting vulnerability assessments would build resiliency capacity statewide by encouraging proactive adaptation planning. It would ensure that the facilities that provide services and government offices maintain functionality in the face of sea level rise, and would decrease the chances of disruption in government services for housing, jobs, education, environment, and other services critical to state functions.

#### 4.2 Identified Needs

Act 178, SLH 2021 has taken initial steps towards developing resiliency for state facilities but remains an unfunded mandate without a dedicated position to coordinate with agencies nor to implement the actions for assessing vulnerability to sea level rise and inform possible adaptation strategies. Thus far, OPSD-CZM staff have facilitated the coordination for this initiative; however, consultant services are needed to provide technical expertise and develop the vulnerability assessment process.

OPSD intends to request an appropriation from the Legislature in the amount of \$400,000 to continue to carry out its charge from Act 178, SLH 2021 and to facilitate the development of a standardized method for conducting vulnerability assessments for state managed facilities.

FEMA studies have demonstrated that **one of the most cost-effective ways to safeguard communities against natural disasters is to adopt and follow hazard-resistant building codes**. Structures outfitted for climate adaptation not only reduce human casualties and societal impacts, but reduce the cost of building damage as well. A <u>2021 report by the National Institute of Building Sciences</u> found that **every \$1 spent on mitigation saves up to \$13 in recovery costs.** Therefore, proactively preparing for sea level rise adaptation will save the state in long-term costs.