SYLVIA LUKE



DEPARTMENT OF BUSINESSEPT. COMM. ECONOMIC DEVELOPMENT & TOURISM

ka 'oihana ho'omohala pā'oihana, 'imi waiwai A ho'omāka'ika'i

No. 1 Capitol District Building, 250 South Hotel Street, 5th Floor, Honolulu, Hawaii 96813 Mailing Address: P.O. Box 2359, Honolulu, Hawaii 96804 Web site: dbedt.hawaii.gov JAMES KUNANE TOKIOKA

DIRECTOR

DANE K. WICKER DEPUTY DIRECTOR

Telephone: (808) 586-2355 Fax: (808) 586-2377

DTS202312121337MI

December 18, 2023

The Honorable Ronald D. Kouchi, President and Members of the Senate Thirty-Second State Legislature State Capitol, Room 409 Honolulu, Hawai'i 96813 The Honorable Scott K. Saiki, Speaker and Members of the House of Representatives Thirty-Second State Legislature State Capitol, Room 431 Honolulu, Hawai'i 96813

Dear President Kouchi, Speaker Saiki, and Members of the Legislature:

For your information and consideration, I am transmitting a copy of the Hawai'i Interagency Council for Transit-Oriented Development (TOD Council) Annual Report, as required by Hawai'i Revised Statutes (HRS) § 226-63(b)(9). In accordance with HRS § 93-16, I am also informing you that the report may be viewed electronically at <u>http://dbedt.hawaii.gov/overview/annual-reports-reports-to-the-legislature/</u> or at the TOD Council website <u>https://planning.hawaii.gov/lud/state-tod/</u>

The Annual Report also provides a summary update of projects contained in the *State of Hawai'i Strategic Plan for Transit-Oriented Development, Revised August 2018*, as periodically updated. The Strategic Plan may be viewed electronically at <u>https://files.hawaii.gov/dbedt/op/lud/TODStratPlan_Aug2018_Current.pdf</u>. Updated project fact sheets may be viewed at https://files.hawaii.gov/dbedt/op/lud/TODStratPlan_AppA-FactSheets_Current.pdf.

Sincerely James Kunarie Tokioka

Enclosure

c: Legislative Reference Bureau

Page left blank

Hawai'i Interagency Council for Transit-Oriented Development 2023 Annual Report

REPORT TO THE THIRTY-SECOND LEGISLATURE REGULAR SESSION OF 2024



Prepared pursuant to Hawai'i Revised Statutes § 226-63(b)(9) by Office of Planning and Sustainable Development and Hawai'i Housing Finance and Development Corporation Department of Business, Economic Development and Tourism State of Hawai'i

December 2023

Page left blank

JOSH GREEN. M.D. GOVERNOR

> SYLVIA LUKE LT. GOVERNOR

MARY ALICE EVANS CO-CHAIR DEAN MINAKAMI

DEPARTMENT OF BUSINESS, ECONOMIC DEVELOPMENT & TOURISM

Mailing Address: P.O. Box 2359, Honolulu, Hawai'i 96804 Website: <u>http://planning.hawaii.gov/state-tod/</u> Telephone: (808) 587-2846 Fax: (808) 587-2824

December 15, 2023

Aloha Legislators:

We are pleased to present the 2023 Annual Report of the Hawai'i Interagency Council for Transit-Oriented Development (TOD Council). The Report fulfills the statutory requirement in Hawai'i Revised Statutes (HRS) § 226-63(b)(9) for the TOD Council to report annually to the Governor, the Legislature, and the mayor of each county on the progress of its activities and progress on the State Strategic Plan for Transit-Oriented Development no later than twenty days prior to the convening of each regular legislative session.

The TOD Council is a 25-member multi-sector body charged with coordinating and facilitating State and county TOD initiatives statewide in support of affordable housing and economic opportunity in TOD communities. The TOD Council promotes mixed-use development, affordable and rental housing, and compact, pedestrianfriendly development in designated transit areas, and encourages State and county agency collaboration and cost-sharing of infrastructure needed to support State and county TOD initiatives.

We are extremely grateful to the Legislature for its continued support of the TOD Council and the annual TOD Capital Improvement Project (CIP) Planning appropriations, which are used to seed TOD projects statewide—that will lead to affordable housing production and improved access to transit in each County. In 2023, the Office of Planning and Sustainable Development awarded \$1 million to the following projects:

- Hale Laulima (Pearl City, Oahu), Hawai'i Public Housing Authority
- Hale Nana Kai O Kea Redevelopment (Kapa'a, Kaua'i), Hawai'i Public Housing Authority
- Kukuiola Village 9 Permanent Supportive Housing (Kailua-Kona, Hawai'i), County of Hawai'i

The TOD Infrastructure Finance and Delivery Strategy (InfraFin) is nearing completion. It identifies near and long-term infrastructure to support housing development, along with specific funding needs targeted to specific areas. It recommends a range of tools and legislative proposals to support financing and implementation of infrastructure. The study was funded by a set-aside of the FY22 TOD



HAWAI'I INTERAGENCY COUNCIL FOR TRANSIT-ORIENTED DEVELOPMENT

CO-CHAIR Telephone: (808) 587-2846 CIP Planning funds through a budget proviso in the Executive Budget and TOD CIP Planning Grant.

We wish to thank the Governor and Legislature, our State and County partners, and each of the TOD Council members for their continued support of the TOD Council's efforts. We look forward to working collaboratively with them in the year ahead toward creating a foundation that builds more affordable housing in mixed-use and walkable TOD communities for generations to come.

Mahalo,

· May Alue Evans

Mary Alice Evans Co-Chair, TOD Council Interim Director, Office of Planning and Sustainable Development

Enclosure

CC:

Governor Josh Green, M.D. Mayor Rick Blangiardi Mayor Mitch Roth Mayor Derek Kawakami Mayor Richard Bissen

Dean Minakami

Dean Minakami Co-Chair, TOD Council Executive Director, Hawai'i Housing Finance and Development Corporation

Lt. Governor Sylvia Luke Legislative Reference Bureau Legislative Auditor Department of Budget and Finance Hawai'i State Public Library System University of Hawai'i Hamilton Library

Hawai'i Interagency Council for Transit-Oriented Development Council Members, Designees, and Alternates as of December 2023

Office of Planning and Sustainable Development (OPSD) Interim Director: Mary Alice Evans (Co-Chair) Designees: Katia Balassiano, Harrison Rue

Hawai'i Housing Finance and Development Corporation (HHFDC) Executive Director: Dean Minakami (Co-Chair) Designee: Randy Chu

Office of the Governor Chief of Staff: Brooke Wilson Designee: Vacant

Department of Accounting and General Services (DAGS) Comptroller: Keith Regan Designees: Chris Kinimaka, David DePonte

> Department of Education (DOE) Interim Superintendent: Keith Hayashi Designees: Randall Tanaka, Roy Ikeda

Department of Hawaiian Home Lands (DHHL) Chairperson: Kali Watson Designee: Darrell Ing, Nancy McPherson

Department of Health (DOH) Director: Kenneth Fink, MD Designees: Lola Irvin, Heidi Hansen Smith

Department of Human Services (DHS) Director: Catherine Betts Designees: Malia Taum-Deenik, Joseph Campos

Department of Land and Natural Resources (DLNR) Chairperson: Dawn Chang Designees: Russell Tsuji, Ian Hirokawa

Department of Public Safety (PSD) Director: Tommy Johnson Designees: Wayne Takara, Harold Alejandro, Melanie Martin

Department of Transportation (DOT) Director: Ed Sniffen Designee: Tammy Lee

Hawai'i Community Development Authority (HCDA) Executive Director: Craig Nakamoto Designee: Ryan Tam

Hawai'i Public Housing Authority (HPHA) Executive Director: Hakim Ouansafi Designees: Barbara Arashiro, Benjamin Park Stadium Authority (SA) Chairperson: Brennon Morioka Designee: John Fink

University of Hawai'i (UH) President: David Lassner Designees: Michael Shibata, Karen Lee

House of Representatives Representative Nadine Nakamura Alternate: Representative Troy Hashimoto

State Senate Senator Chris Lee Alternate: Senator Brandon Elefante

City and County of Honolulu (City) Mayor: Rick Blangiardi Designees: Tim Streitz, Dawn Takeuchi Apuna

County of Hawai'i (COH) Mayor: Mitch Roth Designees: Zendo Kern, April Surprenant, Natasha Soriano

County of Kaua'i (COK) Mayor: Derek Kawakami Designees: Jodi Higuchi Sayegusa, Celia Mahikoa

County of Maui (COM) Mayor: Richard Bissen Designees: Pam Eaton, Marc Takamori, Nolly Yagin, David Yamashita, Scott Forsythe

> Business Representative Catherine Camp, Central Pacific Bank

Developer Representative Laura Kodama, Castle and Cooke

Housing Advocate Kevin Carney, Affordable Housing Connections LLC

U.S. Department of Housing and Urban Development (Ex-officio) Honolulu Field Office Representative: Ryan Okahara Page left blank

1 INTRODUCTION

This report describes the activities and accomplishments of the Hawai'i Interagency Council for Transit-Oriented Development (TOD Council) for calendar year 2023. It fulfills the statutory requirement in Hawai'i Revised Statutes (HRS) § 226-63(b)(9) for the TOD Council to report annually to the Governor, the Legislature, and the mayor of each county on the progress of its activities and progress on the *State Strategic Plan for Transit-Oriented Development* no later than twenty days prior to the convening of each regular legislative session.

Over the past year, the TOD Council and staff focused on advancing the role of TOD in supporting long-term economic resilience, affordable housing, and smart public investments that result in livable, resilient, and equitable communities in Hawai'i.

1.1 Hawai'i Interagency Council for Transit-Oriented Development

The TOD Council was established in 2016¹ as an advisory body to coordinate and facilitate State agency transit-oriented development (TOD), and to facilitate consultation and collaboration between the State and the counties on TOD initiatives.

Focus. The TOD Council focus is to promote mixed-use development, affordable and rental housing, and compact, pedestrian-friendly development in designated transit areas, and to encourage State and county agency collaboration and cost-sharing of infrastructure needed to facilitate State and county TOD initiatives. The TOD Council's statutory responsibilities as defined in HRS § 226-63(b) are listed in the sidebar.

On O'ahu, the State of Hawai'i is the largest landowner along the 20mile Skyline rail corridor, with 2,000 acres of State land around the 21 rail stations (nine operating stations in the first segment, and 12 planned). The State is uniquely positioned to enhance O'ahu's urban environment by applying smart growth and TOD principles to revitalize neighborhoods, increase affordable housing, and improve accessibility to public facilities and services.

TOD COUNCIL DUTIES HRS § 226-63(b)

- Serve as the State's transit-oriented development planning and policy development entity with representation from state and county government and the community;
- (2) Formulate and advise the governor on the implementation of a strategic plan to address transit-oriented development projects, including mixed use and affordable rental housing projects, on state lands in each county;
- (3) Facilitate the acquisition of funding and resources for state and county transit-oriented development programs, including affordable and rental housing projects, on state lands;
- (4) Monitor the preparation and conduct of plans and studies to facilitate implementation of state transitoriented development plans prepared pursuant to this section, including but not limited to the preparation of site or master plans and implementation plans and studies;
- (5) Review all capital improvement project requests to the legislature for transitoriented development projects, including mixed use and affordable and rental housing projects, on state lands within county-designated transitoriented development zones or within one-half mile radius of public transit stations, if a county has not designated transit-oriented development zones;
- (6) Recommend policy, regulatory, and statutory changes, and identify resource strategies for the successful execution of the strategic plan;
- (7) Assemble accurate fiscal and demographic information to support policy development and track outcomes;
- (8) Consider collaborative transit-oriented development initiatives of other states that have demonstrated positive outcomes; and
- (9) Report annually to the governor, the legislature, and the mayor of each county on the progress of its activities, including formulation and progress on the strategic plan no later than twenty days prior to the convening of each regular session.

¹ Act 130, Session Laws of Hawai'i (SLH) 2016 related to the TOD Council are codified in Hawai'i Revised Statutes (HRS) §§ 226-63 and 64; the Act's sections related to the roles and responsibilities of OPSD are codified in HRS § 225M-2(b)(10).

On the Neighbor Islands, similar smart growth and TOD principles are being applied in planning and developing State and county facilities and services to encourage quality growth and vibrant mixed-use neighborhoods around urban and rural public transit centers.

<u>Council Organization & Support</u>. The TOD Council is comprised of 25 members, including representatives from State agencies, the four counties, State Senate, State House of Representatives, and the business, housing, and development communities. It also includes an ex-officio representative from the U.S. Department of Housing and Urban Development (HUD). Current members are listed at the front of this report.

The directors of the Office of Planning and Sustainable Development (OPSD) and the Hawai'i Housing Finance and Development Corporation (HHFDC) serve as co-chairs of the TOD Council. HRS § 225M-2(b)(10) designates OPSD as the lead agency for State smart growth and TOD development planning in the State. In this capacity, OPSD provides staff support to the TOD Council and reviews and approves State agency TOD conceptual development plans.

2 ACTIVITIES AND ACCOMPLISHMENTS

<u>Organization of Report</u>. The TOD Council's activities and accomplishments for calendar year 2023 are reported in accordance with its statutory responsibilities in HRS § 226-63(b).

2.1 TOD Council Meetings and Membership

(1) Serve as the State's transit-oriented development planning and policy development entity with representation from state and county government and the community. [HRS § 226-63(b)(1)]

Through its regularly scheduled meetings and activities, the TOD Council serves as the primary forum for the coordination of statewide TOD policy, funding, and program needs. The TOD Council held seven meetings between January and November 2023. With the end of COVID restrictions in March 2022, TOD Council has been holding hybrid meetings with in-person and virtual participation.

Membership has been updated as agency leadership and staff, elected officials, and appointed members and designees changed. TOD Council would like to acknowledge the community members appointed by the Governor who serve voluntarily: Catherine Camp, Central Pacific Bank, business representative; Laura Kodama, Castle and Cooke, developer representative; and Kevin Carney, Affordable Housing Connections LLC, housing advocate.

2.2 Strategic Plan Formulation and Implementation

(2) Formulate and advise the governor on the implementation of a strategic plan to address transitoriented development projects, including mixed use and affordable and rental housing projects, on state lands in each county. [HRS § 226-63(b)(2)]

The State of Hawai'i Strategic Plan for Transit-Oriented Development (TOD Strategic Plan) was issued in December 2017, with an updated version issued and forwarded to the Governor and State Legislature in December 2018. The TOD Strategic Plan provides a dynamic framework for the State to affect a "unified vision and approach to the development of its properties." It sets forth how the State and counties can collectively act to make better use of public lands and

resources so that public projects help create vibrant communities, provide improved service and accessibility, and increase affordable housing opportunities in proximity to transit. The *TOD Strategic Plan* is available at

https://files.hawaii.gov/dbedt/op/lud/TODStratPlan_Aug2018_Current.pdf.

2.2.1 Strategic Plan Formulation/Implementation: Advisory Support

The Governor's Office is kept apprised of the implementation of the *TOD Strategic Plan* and related projects and initiatives through TOD Council meetings and communications. The Governor's Office is represented on the TOD Council. Actions requiring the Governor's attention are coordinated through the Governor's Office TOD Council representative and the TOD Council co-chairs.

This Annual Report provides the Governor with an update of activities and progress in implementing the *TOD Strategic Plan*. In February 2023, the TOD Council also reviewed and made recommendations to the Governor and the State Legislature on TOD CIP budget requests related to TOD projects identified in the *TOD Strategic Plan*. The 2023 TOD CIP budget recommendations are discussed in **Section 2.5**.

2.2.2 Strategic Plan Formulation/Implementation: Updates to the State *TOD Strategic Plan* and TOD Projects

The *TOD Strategic Plan* and TOD projects contained in the Plan are reviewed and updated annually. New projects are submitted to the TOD Council for inclusion in the *TOD Strategic Plan* as new opportunities emerge. Projects in the *TOD Strategic Plan* are eligible for TOD CIP Planning funds appropriated by the State Legislature. One new project was added in 2023.

Hale Nana Kai O Kea Redevelopment (Kapa'a, Kaua'i), Hawai'i Public Housing Authority (HPHA)

The HPHA Kalanihuia Homes Project was removed due to the limited redevelopment potential of the property at this time.

Over seventy TOD projects are identified in the *TOD Strategic Plan*: several have been completed, many are in the planning and development phase, and others are in the pre-planning phase. **Appendix A** of this report provides a complete list of State and county projects in the *TOD Strategic Plan*, with updated project status, funding, and funding gap information as reported to the TOD Council at its meetings.

Updates on selected TOD projects are summarized in **Section 2.4.** Updated TOD Project Fact Sheets for individual *TOD Strategic Plan* projects are posted at the end of the year to the TOD Council website at:

https://files.hawaii.gov/dbedt/op/lud/TODStratPlan_AppA-FactSheets_Current.pdf.

2.2.3 Strategic Plan Formulation/Implementation: TOD Council Permitted Interaction Groups (PIG)

Four county-focused PIGs have been assisting the OPSD TOD infrastructure financing study consultant team with identifying planned development projects, infrastructure needs and costs, and potential options for funding and financing TOD infrastructure in their respective TOD Pilot

Areas: Iwilei-Kapālama on O'ahu, Līhu'e Town Core on Kaua'i, the Ka'ahumanu Avenue Community Corridor on Maui, and the Ane Keohokalole Highway Corridor in Kailua-Kona on Hawai'i. The county PIGs include representatives of county agencies and State agencies with development or infrastructure interests in each Pilot Area. The PIGs met in December 2023 to discuss recommendations developed over the course of the 18-month TOD Infrastructure Financing project. The report serves as the basis for funding and financing legislation included in the Governor's package to the Legislature and the PRO Housing grant application submitted by the Governor's Office and OPSD for HUD funding.

2.3 Acquisition of Funding and Resources

(3) Facilitate the acquisition of funding and resources for state and county transit-oriented development programs, including affordable and rental housing projects, on state lands. [HRS § 226-63(b)(3)]

The TOD Council serves as a forum for (1) educating its member agencies and the public on best practices, funding, and other resources to support TOD; (2) providing advocacy and facilitating access to funding and resources; and (3) assisting agencies in making individual and multi-agency requests for funding and technical assistance to the State Legislature, other funders, and decision-makers.

See **Section 2.4** for information on TOD CIP Planning appropriations and planning grants for TOD projects and **Section 2.5** for updates on specific TOD projects and funding requests.

2.3.1 Briefings

Pre-Skyline Rail Opening: Senate Ways and Means Committee

With the initial segment of Skyline rail opening at the end of June, it was a milestone year for Honolulu. The 11-mile stretch is the first phase of the project linking East Kapolei (Kualaka'i Station) and Aloha Stadium (Hālawa Station). Legislators and TOD Council members were invited for a preview ride prior to the official opening.

The TOD Council Co-chairs briefed the Senate Ways and Means Committee (WAM) in early June on where and how funding allocated by the Legislature was being spent, and shared a map handout that highlights State and City TOD projects on public lands along the Skyline (see link, https://files.hawaii.gov/dbedt/op/lud/LUD%20website/2023-June_rail%20tour%20handout_20230622-1.pdf).

Senate Ways and Means Committee Site Visits

In between legislative sessions, WAM visits the Neighbor Islands and O'ahu to learn more about current programs and future needs. This year, one focus was TOD projects. TOD Council members joined the committee members and shared updates on various projects. On O'ahu, they toured the O'ahu Community Corrections Center (OCCC) and the proposed future site of the facility in Hālawa where the Department of Agriculture's Animal Quarantine Station is located. The existing OCCC is a potential site for future TOD redevelopment. During its trip to Maui, they toured the future Kahului Civic Center Mixed-Use Complex, which includes a HHFDC residential project and may include a library. It is located next to the Central Maui Transit Hub within the Ka'ahumanu Avenue Community Corridor. On

Kaua'i, they visited the proposed Līhu'e Civic Center Redevelopment and Samuel Mahelona Memorial Hospital projects.

2.3.2 **Grant Application**

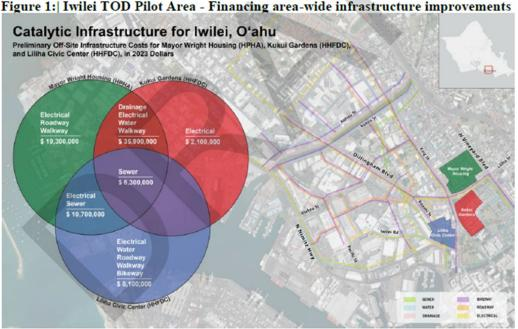
US Department of Housing and Urban Development (HUD) Pathways to Removing Obstacles to Housing (PRO Housing) Grant

Office of Planning and Sustainable Development, Office of the Governor, and State and County Partners

To increase the production and preservation of affordable housing statewide, OPSD partnered with the Governor's Office of Housing to submit an application for US HUD Pathways to Removing Obstacles to Housing (PRO Housing) funding this past October. The theme of the application, Infrastructure Unlocks Housing, reflects the recommendations emerging from HHFDC's "Yes In My Back Yard" efforts and OPSD's Infrastructure Finance and Delivery Strategies in TOD Pilot Areas study. The figure illustrated how regional infrastructure investments enable multiple projects to move forward. Approximately \$10 million was requested to:

- Create a statewide infrastructure bank;
- Create a Community Facilities District or similar financing mechanism in Iwilei, O'ahu; • and
- Fund infrastructure planning and design for TOD projects in Līhu'e, Kaua'i, and for Kahekili Terrace, Maui and Kamakana Villages, Hawai'i.

Funds were also requested to hire two people to serve within OPSD's TOD Branch. Besides managing these PRO Housing projects, the staff will work with the counties to reduce regulatory barriers to affordable housing production and preservation.



A decision from HUD is expected in late 2023, with an estimated project start date of January 2024, if the State grant application is selected for an award.

The grant application is posted at: *https://www.hud.gov/sites/dfiles/CPD/documents/PRO-Housing-FAQs-2023-09-07.pdf*.

2.4 TOD Plans and Studies

(4) Monitor the preparation and conduct of plans and studies to facilitate implementation of state transit-oriented development plans prepared pursuant to this section, including but not limited to the preparation of site or master plans and implementation plans and studies. [HRS § 226-63(b)(4)]

The TOD Council monitors activities related to (1) individual projects identified in the *TOD Strategic Plan*; and (2) regional TOD-related projects that facilitate TOD development for multiple State, county, and private landowners in an area. The *TOD Strategic Plan* currently includes over seventy TOD projects and studies identified by the State and counties. **Table 1** (next page) lists selected TOD projects with studies or project development underway. **Appendix A** (end of this report) summarizes the status of all *TOD Strategic Plan* projects being tracked by the TOD Council. Projects are described in individual TOD Project Fact Sheets, which are available at the TOD Council website, *https://files.hawaii.gov/dbedt/op/lud/TODStratPlan_AppA-FactSheets_Current.pdf*

The next section provides updates on TOD projects and studies that received TOD CIP funding, along with other efforts to enhance State TOD project implementation.

| | | Proj ID | Agency | TOD Station | Project | Proj Phase |
|----------------------|----------------|------------|---------------|-------------------------|---|--------------|
| | | | DHHL | or Area East Kapolei | Kauluokahai Increment II-A, Multi-Family/Commercial | Planning |
| | | | UHWO | East Kapolei, UHWO | UH West Oahu University District | Planning |
| | | 0-03 | UHWO | East Kapolei, UHWO | UH West Oahu Long Range Development Plan | Planning |
| | polei | 0-04 | UHWO | East Kapolei, UHWO | UH West Oahu TOD Infrastructure | Planning |
| | East Kapolei | 0-05 | UHWO | | UH West Oahu Multi-Campus Housing (Faculty/Student/Staff) | Pre-Planning |
| | Ea | 0-06 | DLNR | UH West Oahu | East Kapolei Master Development Plan | Planning |
| | | 0-07 | DOE | Hoopili | East Kapolei High School | Planning |
| | | 0-38 | HDOT | UH West Oahu, Hoopili | Farrington Highway Widening | Design |
| Vahu: State Projects | | 0-12 | НРНА | Pearl Highlands | Hale Lavlima Homes | Planning |
| e Pro | ٧a | 0-13 | SA/DAGS | Halawa | Aloha Stadium Redevelopment / Ancillary Development (NASED) | Planning |
| | Halawa | 0-14 | НРНА | Halawa | Puuwai Momi Homes/Conceptual Master Plan | Planning |
| in ui | | 0-16 | PSD/DAGS | Middle St., Kalihi | Oahu Community Correctional Center (OCCC) Site Redevelopment | Pre-Planning |
| ŏ | | 0-41 | НРНА | Kalihi | Kuhio Park Terrace Low-Rises & Kuhio Homes | Planning |
| | ama | 0-17 | НРНА | Kalihi | Kamehameha & Ka'ahumanu Homes | Planning |
| | K apal | 0-21 | НРНА | Kapalama | School Street Administrative Office Redevelopment | Design/Const |
| | lwilei-Kapalam | 0-39 | HHFDC | lwilei, Kapalama | State Iwilei Infrastructure Master Plan | Planning |
| | 4 | 0-22 | НРНА | lwilei | Mayor Wright Homes Redevelopment | Planning |
| | | 0-23 | HHFDC/DAGS | lwilei | Liliha Civic Center Mixed-Use Project | Planning |
| | | 0-25 | HHFDC | Kakaako | 690 Pohukaina | Planning |
| | | 0-26 | DOE/HHFDC | Kakaako | Pohukaina Elementary School | Planning |
| ulu | 2 | 0-33 | ССН | Pearlridge | Pearlridge Bus Center/TOD Project | Plan/Design |
| C&C of Honolulu | | 0-34 | ССН | Kapalama | Kapalama Canal Catalytic Project/Linear Park | Design |
| of H | 5 | 0-35 | ССН | Chinatown | Chinatown Action Plan | EA/Des/Con |
| C S C | | 0-36 | ССН | Waipahu Transit Center | Waipahu Town Action Plan | Planning |
| | | K-01 | DAGS/COK | Lihue | Lihue Old Police Station/Civic Center TOD Proof of Concept | Pre-Planning |
| | | K-14 | СОК | Lihue | Lihue Civic Center Redevelopment | Planning |
| | | K-15 | СОК | Lihue | Lihue Civic Center Mobility Plan | Completed |
| | | K-04 | COK/KHA/HHFDC | Eleele | Lima Ola Workforce Housing Development | Design/Const |
| | | K-05 | ИН КСС | Puhi | UH Kauai Community College LRDP/Student Housing | Pre-Planning |
| iai | | K-07 | COK/DPW | Hanapepe | Hanapepe Complete Streets Improvements | Design/Const |
| Kavai | | K-08 | HHSC/COK | Kapaa | Mahelona State Hospital/TOD Master Plan | Planning |
| | | K-09 | COK/DPW | Mahelona | Kawaihau/Hauaala/Mailihuna Road Complete Streets & Safety | Construction |
| | | K-10 | COK/DPW | Koloa School | Poipu Road Safety & Mobility Proj (fka Poipu Multi-modal Improvmts) | Plan/Design |
| | | K-13 | COK/PD | Kekaha-Lihve Line | Waimea 400 (fka Waimea Lands Master Plan) | Planning |
| | | K-16 | COK/KHA | Kilavea Gym/Anaina | Kilauea Town Affordable Housing Expansion | Planning |
| | | K-17 | НРНА | Kapahi Shuttle Route | Hale Nana Kai O Kea | Planning |

Table 1. TOD Projects Underway or Being Initiated in Fiscal Years 2023 and 2024

| | Proj | Agency | TOD Station | Project | Proj Phase |
|--------|------------|---------------------|-------------------|--|-----------------|
| | ID H-01 | СОН | or Area Keaau | Keaau Public Transit Hub | Pre-Planning |
| | | | | | |
| | H-02 | | Keaau | Keaau Public Wastewater System | Pre-Planning |
| | H-13 | СОН | Pahoa | Pahoa Transit Hub | Planning |
| | H-05 | сон | Hilo | Ka Hui Na Koa O Kawili Affordable Housing | Construction |
| Hawaii | H-14 | НРНА/СОН | Hilo | Lanakila Homes/Complete Streets/Multi-Modal Improvements | Planning |
| Hav | H-09 | сон | Kailua-Kona | Kona Transit Hub | Planning |
| | H-15 | DAGS/COH | Kailua-Kona | State Kailua-Kona Civic Center | Pre-Planning |
| | H-10 | H-10 COH North Kona | | Ulu Wini Housing Improvements | Des/Constr |
| | H-11 | сон | North Kona | Kamakana Villages Senior/Low Income Housing | Pre-Planning |
| | H-12 | HHFDC/COH | North Kona | Kukuiola & Village 9 Affordable Housing | Plan/Des/Constr |
| | M-01 | HHFDC/COM | Lahaina | Villages of Lealii Affordable Housing | Plan/De sign |
| | M-06 | сом | Lahaina-Kaanapali | West Maui TOD Corridor Plan | Plan/Completed |
| | M-02 | HHFDC/DAGS | Kahului | Kahului Civic Center Mixed-Use Complex | Plan/Design |
| Maui | M-03 | СОМ | Kahului | Central Mavi Transit Hub | Construction |
| - | M-04 | DAGS/ HHFDC | Wailuku | Wailuku Courthouse Expansion | Plan/Design |
| | M-07 | НРНА | Wailuku | Kahekili Terrace Redevelopment/Master Plan | Planning |
| | M-05 | сом | Wailuku-Kahului | Kaahumanu Ave Community Corridor Plan | Completed |

Table 1. TOD Projects Underway or Being Initiated in Fiscal Years 2023 and 2024 (cont.)

15-Dec-23

Projects Awarded TOD CIP Planning Grants 2.4.1

Since establishment of the TOD Council in 2016, the State Legislature has in most years appropriated CIP funds to OPSD for TOD CIP Planning projects. The TOD CIP Planning funds are used to seed master planning or infrastructure assessment efforts that will advance TOD projects near transit nodes—with emphasis on projects that require multi-agency cooperation and collaboration and address State TOD objectives in the TOD Strategic Plan. This year's awards and the status of projects funded in prior years are summarized below.

FY 2024 TOD CIP Planning, Statewide [Act 164, SLH 2023]

Three TOD project proposals were announced as this year's selection of TOD CIP funds at the September 2023 TOD Council meeting. The purpose of the funds is to encourage the development of affordable housing, mixed-use, walkable, and compact communities near transit on O'ahu and on the Neighbor Islands. http://planning.hawaii.gov/lud/state-tod/hawaiiinteragency-council-for-transit-oriented-development-meeting-materials/.

Hawai'i Public Housing Authority

Hale Laulima, Pearl City, O'ahu

The project includes exploring development potential with massing models, initiating environmental review, and assessing brownfields issues as required by HUD. The current facility built in 1981 is underutilized and low-density, with only 36 residential units on a 3.96acre property. Redeveloping the site will connect and contribute to the surrounding community, and potentially house hundreds of additional residents. It is within walking distance of the Waiawa (Pearl Highlands) Skyline station. HPHA executed a master developer agreement earlier this year with Highridge Costa Development Company (HCDC) for HPHA's Ka Lei Momi redevelopment effort, which includes Hale Laulima.

Hawai'i Public Housing Authority

Hale Nana Kai O Kea Redevelopment, Kapa'a, Kaua'i

The project includes planning for redevelopment of the site to increase the number of residential units and integrate it within the Samuel Mahelona Memorial Hospital's (SMMH) Master Plan Update and Programmatic EIS. The 3.47-acre parcel is underutilized and has only 38 units. Redevelopment will help meet the housing shortage and support the SMMH Master Plan vision for a vibrant community. The funds will help HPHA with conducting massing studies, infrastructure assessment, and environmental reviews.

>> County of Hawai'i, Office of Housing and Community Development

Kukuiola Village 9 Permanent Supportive Housing, Kailua-Kona, Hawai'i

The project includes planning for up to 160 permanent supportive housing units and support facilities. These rentals will serve as permanent housing for formerly homeless and those earning 60% or below the area median income (AMI). This project is Phase 3 of an overall project, and includes working on topography, site planning, concept layouts, architectural designs, unit count, and a possible traffic impact report. The 10.59-acre site is next to an existing sewer line and roads are in place. It also has water, electrical, and telephone available. The project lies within the TOD Infrastructure Financing Study's Pilot Area. It is in close proximity to the West Hawai'i Civic Center and near a major transit line.

\$1,000,000

\$250,000

\$350,000

FY 2023 TOD CIP Planning, Statewide [Act 248, SLH 2022]

In 2022, the Legislature appropriated \$2 million in CIP funds to OPSD for statewide planning of TOD projects identified in the TOD Strategic Plan. Proposals requesting a total of \$2.432 million were submitted. Five projects were awarded funding: two State projects and three county projects. More information on the grants awarded is provided under the September 9, 2022 meeting at

http://planning.hawaii.gov/lud/state-tod/hawaii-interagency-council-for-transit-orienteddevelopment-meeting-materials/.

Kamehameha and Ka'ahumanu Homes Redevelopment, Kalihi, O'ahu

The project includes planning for the proposed redevelopment of 23.4 acres of aging public housing into a mixed-use, mixed-income community—a priority for HPHA. It will increase the number of affordable housing units within walking distance of two planned rail stations. Proximity to DOE school facilities provides an opportunity for collaboration around teacher and workforce housing. The project lies in an Urban Honolulu Opportunity Zone census tract. HPHA executed a master developer agreement earlier this year with Highridge Costa Development Company (HCDC) for HPHA's Ka Lei Momi redevelopment effort, which includes these sites.

University of Hawai'i System

Hawai'i Public Housing Authority

UH West Oʻahu University District (Non-Campus) Lands Feasibility Study, East Kapolei, Oʻahu

In-Progress

The project will identify and evaluate revenue generating potential of development of the UH West O'ahu (UHWO) University District Lands to support the University's mission and quide potential TOD development to achieve a compact, mixed-use, walkable transitoriented community near schools, jobs, and services. This is a priority TOD project for UH and the State with two rail stations adjacent to the UHWO campus and its potential to catalyze TOD in the East Kapolei area as envisioned in the City's East Kapolei Neighborhood TOD Plan.

>> County of Hawai'i / State Department of Accounting and General Services \$400,000

Kailua-Kona Transit Hub Planning, Kailua-Kona, Hawai'i

The project includes site selection, conceptual master planning, and preparation of an Environmental Assessment (EA) for the County's Kailua-Kona Transit Hub, including the potential co-location of a State office facility to consolidate leased office space in the Kona area. The project will provide essential transit infrastructure in support of TOD in the Kailua-Kona region and supports implementation of the County's move to a hub-and-spoke transit system. The potential for co-location of a State civic center will improve access to services for clients and employees and support increased ridership on County transit in the region. Portions of the study area lie within Kailua-Kona Opportunity Zone census tracts.

County of Kaua'i Housing Agency

Waimea 400 Affordable Housing Master Plan, Waimea, Kaua'i

The project includes master planning, predevelopment engineering, and technical studies for approximately 200 units of affordable housing on 30 acres of County-owned land within the County's Waimea 400 project area. The Waimea 400 lands are adjacent to Waimea Town,

\$2.000.000

\$250,000

\$425.000 In-Progress

In-Progress

\$350.000 In-Progress

State schools, and health care facilities. The award enables County implementation of its completed Waimea 400 Plan and supports delivery of housing on County lands adjacent to State facilities served by County transit. The housing master plan will complement the creation of a walkable, pedestrian-oriented neighborhood near recreational, agricultural, and open space in the Waimea 400 Plan.

>> County of Kaua'i Housing Agency

Kīlauea Town Affordable Housing Master Plan, Kīlauea, Kauaʻi

The project includes master planning, predevelopment engineering, and technical studies for a master planned residential community adjacent to Kīlauea Town Center, which will provide approximately 200 affordable housing units on approximately 48 acres. The proposed housing aligns with County plans for Kīlauea Town and furthers County efforts to provide housing outside of areas impacted by storm-related flooding and road closures. The County has CBDG-Disaster Recovery funds for a portion of project costs.

FY 2022 TOD CIP Planning, Statewide [Act 88, SLH 2021, Sec 26.K.2]

In 2021, the Legislature appropriated \$2 million in CIP funds to OPSD for statewide planning of TOD projects identified in the *TOD Strategic Plan*. Six proposals requesting a total of \$2.675 million were submitted. Each proposal made a compelling case for funding as each project was at a critical juncture where funding now would contribute significantly to project success. All six projects were awarded funding at a reduced level.

➡ County of Kaua'i

Līhu'e Civic Center Redevelopment Plan, Līhu'e, Kaua'i

The project includes preparing a conceptual redevelopment plan for the Līhu'e Civic Center to support mixed-use development, including housing, commercial uses, and other services such as a childcare facility, and preparation of a phasing plan for redevelopment of the property. The project supports County plans to revitalize the Līhu'e Town Core to provide much-needed affordable housing and create a civic and commercial anchor for Līhu'e Town and gathering place for the island. Conceptual schemes and a high-level redevelopment strategy will support County efforts to attract development partners. The project will be coordinated with the FY21 TOD CIP-funded Līhu'e Civic Center mobility planning project to better serve State TOD projects and facilities in the town core.

► UH-West O'ahu

UHWO Non-Campus Lands Urban Design Plan (UDP) Update, East Kapolei, Oʻahu

Funds are being used to update the UHWO Non-Campus Lands UDP (November 2011) for consistency with the City's East Kapolei Neighborhood TOD special district and zoning maps for the station areas in East Kapolei, O'ahu. Non-Campus Lands include two key TOD areas surrounding the UHWO (Keone'ae) and East Kapolei (Kualaka'i) transit stations. The revised plan will streamline the City permit review process and provide a vision for future development of the Non-Campus Lands as well as design principles/guidelines to ensure development is compatible with the campus and supports TOD densities in the City's adopted East Kapolei TOD Plan.

\$375,000

In-Progress

\$2.000.000

<u>\$350,000</u>

In-Progress

\$125,000 In-Progress

Department of Land and Natural Resources

East Kapolei TOD Conceptual Urban Design Plan, East Kapolei, Oʻahu

The project includes the preparation of a conceptual urban design plan for two DLNR East Kapolei parcels in East Kapolei, O'ahu: one adjacent to the Keone'ae Rail Station; the second situated mauka and east of the Kualaka'i Parkway and Farrington Highway intersection; and third parcel along Farrington Highway and west of Kualaka'i Parkway. The urban design plan will include developing alternative site plan layouts, architectural design themes and guidelines, architectural renderings, circulation plan, and public realm improvements to provide walkable, livable mixed-use development in proximity to the rail stations.

Hawai'i Public Housing Authority

Kahekili Terrace Housing Master Plan, Kahului, Maui

The project involves master planning and preparation of an EA for the redevelopment of a 3.9-acre portion of HPHA's Kahekili Terrace in Wailuku, Maui, to provide additional density to increase the number of affordable, work force, and/or market rate housing units on the property. The project will further support and enhance the Wailuku Redevelopment Area and incorporate elements to enable safe access for pedestrians, bicyclist, motorist, and transit users within the community. HPHA executed a master developer agreement earlier this year with Highridge Costa Development Company (HCDC) for HPHA's Ka Lei Momi redevelopment effort, which includes this site.

Hawai'i Public Housing Authority

Pu'uwai Momi Housing Redevelopment Master Plan, Hālawa, Hawai'i

The project includes master planning for the redevelopment of Pu'uwai Momi Housing situated adjacent to the Hālawa Rail Station and next to the Aloha Stadium redevelopment area. The master plan will articulate the potential for redevelopment of Pu'uwai Momi into a vibrant, mixed-use community that integrates affordable housing into the urban fabric envisioned in the City's Hālawa Area TOD Plan. HPHA executed a master developer agreement earlier this year with Highridge Costa Development Company (HCDC) for HPHA's Ka Lei Momi redevelopment effort, which includes this site.

➤ County of Hawai'i / Hawai'i State Public Library System (HSPLS) \$100,000

Pāhoa Transit Hub Site Selection and Planning, Pāhoa, Hawai'i

The TOD CIP Planning grant is funding planning studies for site selection, conceptual site design, and preparation of an EA for the County Pāhoa Transit Hub in Pāhoa Town to support a hub-and-spoke fixed route transit system for the County. The project is important to improving transportation options and access for residents of the lower Puna area, one of the County's fastest growing areas. In 2022, HSPLS contributed \$350,000 in CIP planning funds to explore and plan for the potential co-location of a new Pāhoa Public Library with the Transit Hub.

Office of Planning and Sustainable Development

TOD Infrastructure Financing & Delivery Strategies for TOD Pilot Areas

A budget proviso in Section 39 of Act 88, SLH 2021 set aside at least \$300,000 of the FY22 State TOD CIP Planning Fund appropriation to conduct a TOD infrastructure financing study. The primary tasks include:

12

\$300,000 In-Progress

\$400,000 In-Progress

In-Progress

\$500,000

In-Progress

\$225,000

In-Progress

- Identify alternative financing tools and cost recovery mechanisms to recapture upfront State infrastructure investments;
- Examine specific financing, cost recovery, and value capture tools for a TOD Pilot Area in each county;
- Analyze barriers and strategies to implement tools for TOD; and
- Develop recommendations, including any legislation, to implement tools for each TOD Pilot Area.

The proviso requires consultation with key funding decision makers at the State and county levels. This advisory group has been a forum for dialogue on funding mechanisms that are needed to allocate resources and costs wisely.

The TOD pilot areas for the study are: Iwilei-Kapālama on O'ahu; Līhu'e Town core on Kaua'i; Ka'ahumanu Community Corridor for Maui; and a segment of the Ane Keohokalole corridor for Hawai'i. The TOD Pilot Areas selected by the counties share common characteristics: key transit centers or corridors targeted for growth and affordable housing, with significant State and county assets and facilities planned or in place They also face infrastructure deficits that will require coordinated public and private investment to achieve the TOD vision for each area. Each TOD Pilot Area presents unique resources, challenges, and opportunities to achieve successful TOD, and the study areas are at different levels of readiness for TOD.

A multidisciplinary consultant team led by HR&A Advisors is conducting the 18-month study. The consultant team completed in-person site visits of the four TOD Pilot Areas in June 2022 and met with key State and county stakeholders to identify issues and opportunities for TOD and infrastructure delivery in each TOD Pilot Area. The team completed compiling data on planned development and infrastructure needs from county and State agencies. The study is nearing completion of the fourth phase of identifying potential financing tools and strategies, with the final report to be published in December 2023.

FY 2021 TOD CIP Planning, Statewide [Act 6, SLH 2020, Sec 4.K.1] \$1,500,000

In 2020, the Legislature appropriated \$1.5 million in CIP funds to OPSD for statewide planning of TOD projects identified in the *TOD Strategic Plan*. This was the first year funds could be directed to Neighbor Island TOD projects, since previous years' funding had been limited to O'ahu.

Nine proposals requesting a total of \$3.43 million submitted. Four projects were selected for funding and project status is summarized below. More information on the proposals submitted and the four projects funded is posted under the October 13, 2020 meeting at *http://planning.hawaii.gov/lud/state-tod/hawaii-interagency-council-for-transit-oriented-development-meeting-materials/.*

Hawai'i Public Housing Authority / County of Hawai'i

Lanakila Homes/County of Hawai'i Multi-Modal Transportation Project, Hilo, Hawai'i In-Progress The project is a joint State/County effort involving planning and design for development of low-income and affordable housing units on an 8-acre area of HPHA's Lanakila Homes in Hilo, Hawai'i—incorporating the County of Hawai'i's Complete Streets and Multi-Modal Transportation elements in site planning and design to enhance "first and last mile" walking and bicycling opportunities and facilitate access to existing and planned bus facilities within Hilo town. HDR was selected as the prime consultant, and the project kicked off in October

\$550.000

2022. HPHA executed a master developer agreement earlier this year with Highridge Costa Development Company (HCDC) for HPHA's Ka Lei Momi redevelopment effort, which includes this site.

➤ County of Maui

West Maui TOD Corridor Plan, Lahaina-Kā'anapali, Maui

The project entails planning and development of an implementation strategy for a transit corridor running along Honoapi'ilani Highway from the Lāhaina Recreation Complex to Whalers Village in the Kā'anapali Resort area. Nelson Nygaard is the prime consultant and site visits, stakeholder meetings, and project advisory committee meetings have been held. Due to the West Maui wildfires, the final report on the project is being adjusted to include recommendations for using the plan's principles and recommendations to support recovery efforts and long-term rebuilding.

>> County of Kaua'i

Līhu'e Civic Center Mobility Plan, Līhu'e, Kaua'i

The project involves the preparation of a Civic Center Mobility Site Plan and development of parking management strategies for the Līhu'e Civic Center campus to support County TOD redevelopment at the Civic Center site and TOD on adjacent State properties. A consultant team led by Nelson Nygaard has conducted site assessments and design charrettes for conceptual planning, and the final plan was presented at the November 17, 2023 TOD Council meeting.

Hawai'i State Public Library System / Dept of Accounting and General Services \$200,000

Integrated Kahului Library/Kahului Mixed-Use Civic Center Complex, Kahului, Maui Completed

This planning study will identify programming needs for a new Kahului Public Library and examine possible integration of the library into the DAGS Mixed-Use Civic Center Complex site in Kahului, Maui. A project team led by hi-arch-y llp has completed a development program, case precedents study, and preliminary conceptual site plans for the mixed-use library/civic center facility for HSPLS and DAGS consideration.

| State TOD Planning and Implementation Plan, Island of Oʻahu | Completed |
|--|-------------|
| Office of Planning and Sustainable Development | \$1,000,000 |
| FY 2018 TOD CIP Planning, Oʻahu [Act 49, SLH 2017, Sec 30.K.3] | \$1,000,000 |

The CIP TOD appropriation was used for master planning, site planning, and infrastructure assessments for State agency transit-oriented development projects near proposed rail stations in the State TOD priority areas of East Kapolei, Hālawa-Stadium, and Iwilei-Kapālama. The final report was completed in July 2020. Findings on the anticipated land use scenarios for each priority area, compiled infrastructure improvements and costs for infrastructure necessary to support projected buildout, and a financial analysis of various financing options for the necessary infrastructure improvements are contained in the final report and subconsultant reports posted at the TOD Council website:

https://files.hawaii.gov/dbedt/op/lud/20200811_StateTODProjectReport/State-TOD-PIP-Proj_WebReport-w-Appendices_202007.pdf.

\$500,000

In-Progress

\$250,000 Completed

FY 2018 Other TOD Project Appropriations

► DAGS / Stadium Authority (SA)

New Aloha Stadium Entertainment District Project (NASED)

DAGS/Stadium Authority received \$10 million for master planning and preparation of a programmatic EIS for the approximately 100-acre NASED Project, which has a Stadium Project component and Real Estate Project component. Three development teams were shortlisted to participate in the Stadium Project's P3 RFP solicitation. A P3 RFP for the Real Estate Project was issued and a short-list of development teams announced for the Real Estate Project. The Final Programmatic EIS was accepted in September 2022. To follow the progress of the Aloha Stadium Redevelopment project, visit the NASED website, *https://nased.hawaii.gov/*.

DAGS / University of Hawai'i Community Design Center (UHCDC)

Līhu'e Civic Center TOD Proof of Concept Project

The Legislature appropriated \$250,000 to DAGS for UHCDC to conduct a TOD Proof of Concept study for a key community site. DAGS selected the Līhu'e Civic Center area to examine the TOD potential of the State-owned former Līhu'e Police Station site. The project work will incorporate and complement the County's Līhu'e Town Center revitalization efforts. Stakeholder engagement and work on preliminary concepts is proceeding.

> OPSD / University of Hawai'i Community Design Center

Waipahu TOD Proof of Concept Project

The course work and directed research by the UH CDC project team was completed and presented to the TOD Council in January 2018. The work provides a framework for integrative analysis and planning for the development of all State parcels within the ½-mile radius of the Waipahu transit station.

FY 2017 TOD CIP, O'ahu [Act 124, SLH 2016, Sec 5.K.1.01]

In 2016, the Legislature appropriated \$500,000 in CIP funds to OPSD for FY 2017 to undertake plans for site master planning for State lands in TOD areas on O'ahu. Project status is summarized below.

DAGS / Stadium Authority

Aloha Stadium Redevelopment and Ancillary Development: Pu'uwai Momi Scoping In-Progress The grant funds were bundled into the DAGS/Stadium consultant contract for the New Aloha Stadium Entertainment District (NASED) Project, and later re-programmed to develop preliminary plan schemes and a market study for redevelopment of HPHA's Pu'uwai Momi Homes site, as well as alternatives that could distribute the total anticipated HPHA residential units throughout the three-phased NASED project area. This was done to facilitate integration of the overall redevelopment scheme for State lands in the Halawa rail station area. Alternative conceptual HPHA housing schemes have been prepared and a highest-and-best-use market study of the Pu'uwai Momi parcel completed. Additional studies related to archaeological, historic, and cultural resources were completed.

\$200,000

\$500,000

In-Progress

\$250,000

\$250,000 Completed

In-Progress

Department of Land and Natural Resources

East Kapolei Lands—Strategic Master Plan

A consultant team conducted an initial market study and conceptual strategic plan for four DLNR parcels situated adjacent to UH West O'ahu, DR Horton Ho'opili lands, and the Keone'ae (UH West O'ahu) transit station. The funds supplemented the conceptual strategic plan to incorporate TOD elements. The strategic plan is the foundation for the preparation of an EIS for the two TOD parcels and informs the urban design plan to be prepared with funding from the DLNR FY22 TOD CIP planning grant. The EIS and urban design work are underway, and the draft urban design concepts were presented to the TOD Council at its September 2023 meeting.

| ₩ Uł | H Honolulu Community College (HCC) | \$100,000 |
|------|------------------------------------|-----------|
| UH H | CC Campus—TOD Study | Completed |

UH HCC Campus—IOD Study

The report, which assessed potential TOD options in conjunction with the future transit station planned on the HCC campus, was completed in 2019 and presented to the UH Board of Regents. A presentation on the HCC TOD study findings was made to the TOD Council at its June 2019 meeting.

2.4.2 **Presentations and Project Updates**

City TOD Planning and Zoning Update: Halawa TOD Plan Zoning Tim Streitz, City and County of Honolulu Department of Planning and Permitting, TOD Division

The presentation provided information to TOD Council members on the City's proposed zoning changes in the Aloha Stadium Area, based on the Halawa Area TOD Plan. The new zoning (if adopted) will allow 2,000-6,000 new residential units, about 1.7 million square feet of commercial space, and several hundred hotel rooms. It changes districts from residential to mixed-use to allow for residential-commercial uses on the same property. The Stadium site is currently zoned R-5, which allows up to 25 feet in height for single family districts. BMX-3 will allow a bonus height of 125 feet if the developer provides community benefits within the district. The proposal allows maximum height of 250 feet next to the rail station and transitions lower as the area further from the station.

The TOD Special District allows for bonus heights and density. Projects requesting significant height and density bonuses will need to provide community benefits that could include:

- Affordable housing beyond the island-wide affordable housing requirement.
- Open space, parks, and plazas. •
- Right-of-way improvements. •
- Financial contributions to existing community amenities or public uses. •
- Facilities that enhance multi-modal transportation and pedestrian experience. •

The TOD Special District regulations include form-based guidance. Applications bypass discretionary review and go straight to building permit, if plans comply with the proposed code. Mr. Streitz noted that all Neighborhood TOD Plans have been adopted. After the June 2023 TOD Council presentation, the City Planning Commission approved the proposed zoning and forwarded it to the City Council for adoption.

Completed

Slides for this presentation are included in a PDF posted at: https://files.hawaii.gov/dbedt/op/lud/20230616%20TOD%20Mtg/03-HalawaAreaTODPlanZoning.pdf

Liliha Civic Center and Iwilei Infrastructure Master Plan Randy Chu, Hawai'i Housing Finance and Development Corporation (HHFDC)

The presentation provided an update to TOD Council members on infrastructure improvements needed in Iwilei in order to encourage additional housing units and mixed-use development, along with concepts for proposed redevelopment of the Liliha Civic Center on the historic OR&L train station site.

Over the next 30 years, redeveloped properties in Iwilei are expected to increase to a total of 27,400 new units. The project area has over 700 properties in an approximately 555-acre area. A number of public and private landowners are planning for redevelopment including State properties like Liliha Civic Center (DAGS/HHFDC) and Mayor Wright Homes (HPHA), and private developers like Kamehameha Schools and Castle & Cooke. With the anticipated growth, sewer, water, drainage, transportation, and electrical improvements will be needed.

This project had three main components: Liliha Civic Center Development Program and Master Plan, Iwilei Infrastructure Improvement Master Plan, and a Programmatic EIS. The purpose of the master plan was to:

- Identify infrastructure improvements that will advance landowner goals;
- Support broader TOD goals for the State and City; and
- Facilitate the vision for redeveloping the Iwilei neighborhood into a more walkable community with affordable housing and access to services and employment centers.

The total estimated cost of these projects is \$1.245 billion. Additional discussions with the City will need to take place regarding phasing and financing. HHFDC can allocate funds so that the State can proceed with the infrastructure projects. During FY24, HCDA will be working on electrical improvements identified in the Iwilei Infrastructure Master Plan. The area is also the O'ahu pilot area for OPSD's TOD Infrastructure Financing and Delivery Strategy.

Slides for the presentation are included in a PDF posted at: https://files.hawaii.gov/dbedt/op/lud/20230421%20TOD%20Mtg/05-InfrastructureImprovementMasterPlanIwileiSummaryFINAL.pdf

DLNR East Kapolei Conceptual Urban Design Plan

Lauren Yasaka, Department of Land and Natural Resources; Nelson Pang, James McConnell, and Joey Scanga, HDR

DLNR's goal is to provide about 64 acres of industrial land, 124,000 square feet of retail and office space, 1,000 units of residential, and a 180-key hotel in the growing East Kapolei region. The project involves developing three DLNR parcels: Parcel #1 (adjacent to the Keone'ae Rail Station); Parcel #2 (east of the Kualaka'i Parkway and Mauka of Farrington Highway intersection); and Parcel #3 (across UH-West O'ahu along Farrington Highway west of Kualaka'i Parkway). DLNR's consultant HDR presented several scenarios and site layouts that could accommodate their programming needs. The concepts take into context the

Skyline rail stations, transit, terrain, views, UH-West O'ahu, and overall circulation. DLNR is procuring an EIS for these properties.

Before construction can begin on the buildings, additional infrastructure will be needed. OPSD along with its State and City partners will be working on the East Kapolei TOD Infrastructure Implementation Master Plan in 2024 based on possible buildout scenarios from the area's landowners. A consultant is expected to be onboard in early 2024.

The DLNR East Kapolei Conceptual Urban Design Plan was funded by OPSD through a \$300,000 TOD CIP Planning Fund Award in 2021. East Kapolei is designated as one of three Priority Areas on the Island of O'ahu in the State TOD Strategic Plan. Buildout of the property should provide DLNR with a source of ongoing revenue while contributing to the community's affordable housing stock.

Slides for HPHA's presentation are included in a PDF posted at: https://files.hawaii.gov/dbedt/op/lud/20230915%20TOD%20Mtg/03-20230915EKTODUrbanDesignPlan.pdf

2.4.3 Other TOD Project Initiatives

<u>State Facility Mixed-Use Projects</u>. OPSD TOD staff continue to work with the HSPLS, DAGS, and the County of Hawai'i on exploring the potential for co-locating and integrating public library facilities in projects with other uses, such as affordable housing, other government services, and commercial and other community uses—especially in proximity to transit hubs. Over the last decade, public library systems across the U.S. have been reimagining and co-locating their libraries to provide housing and other public services and serve as community hubs.

The HSPLS Kahului Library Study funded in 2020 and the Pāhoa Public Library/Pāhoa Transit Hub Site Selection and Planning project funded in 2021 are the first efforts to determine how this integration could be done in Hawai'i. Similar opportunities were explored in the Phase 2 master planning underway at the Samuel Mahelona Memorial Hospital TOD project site at Kapa'a, Kaua'i.

<u>SCR 162 Housing Capacity Study</u>. Senate Concurrent Resolution (SCR) 162 and House Resolution (HR) 188, passed in the 2023 legislative session, requested that OPSD identify sites with capacity to accommodate 10,000 new homes per year for the next 50 years—to the extent allowed by the availability of urban lands, capital, subsidies, and incentives as well as market demand. A working group from HHFDC, HCDA, HPHA, and Office of the Governor assisted in the study. The study included:

- 1. Review and summary of housing need, housing studies, and housing trends pertaining to housing need and demand;
- 2. Review of the benefits of pursuing TOD in urbanized areas and the mapping of TOD areas statewide;
- 3. Review and summary of housing needs and housing capacity contained in county plans related to TOD areas;
- 4. High-level assessment of housing development potential within or in proximity to these TOD areas, focused initially on identified TOD projects; and
- 5. Development of recommendations for actions to promote and preserve affordable housing in TOD areas.

The report concluded that housing needs can best be met through a coordinated investment strategy based on increasing residential density and public investment in affordable housing and infrastructure capacity in TOD areas statewide. In one key example, OPSD identified as many as 77 public schools comprising 1,205 acres within TOD areas statewide thatcould potentially site teacher and staff housing. Related work being done by the School Facilities Authority (SFA) pursuant to Act 172 will explore how the co-location of teacher and staff housing might be pursued—and appropriate housing site area and density for public school campus types—to realize the housing potential of public school campuses in TOD areas. A preliminary estimate by SFA staff is that at least 20% of the 1,200 acres of public school lands could accommodate teacher and staff housing. While not all school sites could accommodate housing, a quick scan of national examples of teacher housing projects completed or planned had housing yields ranging from 20 to 106 units per acre.

East Kapolei Infrastructure Implementation Master Plan. HCDA received an appropriation of \$500,000 for the preparation of the master plan, which will be transferred to OPSD to undertake the project. OPSD and partnering agencies will be working to identify public and private backbone infrastructure improvements required to support the full build-out of TOD in the East Kapolei area adjacent to the three Skyline Stations. OPSD will be the project lead. An RFP was issued in September 2023. The project is expected to start in early 2024 and will take approximately twenty-four (24) months to complete. The funds from the project were delegated from the Hawai'i Community Development Authority.

2.5 Review of CIP Requests to the 2023 State Legislature

(5) Review all capital improvement project requests to the legislature for transit-oriented development projects, including mixed use and affordable and rental housing projects, on state lands within county-designated transit-oriented development zones or within a one-half-mile radius of public transit stations, if a county has not designated transit-oriented development zones. [HRS § 226-63(b)(5)]

The TOD Council reviewed the following projects for CIP funding by the Governor and Legislature. OPSD and HHFDC briefed key legislators on the requests for CIP funding and transmitted recommendations on the funding requests to the Legislature in February 2023.

1. PSD900–O'ahu Community Correctional Center (OCCC), O'ahu – FY2024, \$15M [Not Funded] Request for Proposals for the solicitation and delivery of the new OCCC facility. Plans, land acquisition, design, and construction for professional services to plan, develop, facilitate, and assist the State on the solicitation, procurement, and project delivery for the new OCCC.

2. HTH840–Wastewater Treatment Revolving Fund [for Pollution Control,] Statewide – FY2024, \$29.5M [Funded]

Construction funds to provide State match for federal capitalization grants for wastewater projects. Funds to be transferred to the Water Pollution Control Revolving Fund pursuant to Chapter 342D, HRS. This project is deemed necessary to qualify for federal aid financing and/or reimbursement.

3. HTH840–Safe Drinking Water Revolving Fund, Statewide – FY2024, \$32.6M [Funded] Construction funds to provide State match for federal capitalization grants for drinking Water Treatment Revolving Loan Fund, pursuant to Chapter 340E, HRS. This project is deemed necessary to gualify for federal aid financing and/or reimbursement.

4. BED144–Statewide TOD Planning – FY2024, \$2M

Funds would be used for planning and feasibility studies, master plans, infrastructure assessments, cost estimation, preparation of environmental review documents as needed to advance TOD priority projects identified in the State TOD Strategic Plan, including support for coordination and collaboration of State and county agencies to plan and implement key projects.

- 5. AGR131-New Animal Quarantine Station FY2024, \$2M Funds for new facility and enhanced services in Halawa-Stadium State TOD Priority Area.
- 6. BED180- Transfer of FY20222 General Fund Appropriation to Stadium Development Special Fund (SDSF) - FY2024, \$49.5 [\$49.5M]

Transfers general funds appropriated in 2022 to SDSF for stadium redevelopment.

- 7. BED150-Kākāʿāko Street Improvements, Oʿahu FY2024, \$1M, \$17.5M [\$4.5M C Funds, \$4.5M S Funds] Plans, designs, and construction for Kākā'āko Street improvements.
- 8. AGS221-Kahului Civic Center, Maui FY2024, \$9M [Funded] Plans, land, design, and construction for Kahului Civic Center Facility Mixed-Use Development. (TOD Strategic Plan Project).
- 9. BED160-Cash Infusion into Rental Housing Revolving Fund (RHRF) for Affordable Housing, Statewide FY2024, \$200M [\$100M] General fund infusion to HHFDC's RHRF to provide more affordable rental housing.
- 10. BED160-Cash Infusion into Dwelling Unit Revolving Fund (DURF), Statewide FY2024, \$250M [\$50M] General fund infusion to HHFDC's DURF to boost financing for affordable housing units.
- 11. HTH212-Samuel Mahelona Memorial Hospital (SMMH) FY2024, \$7.5M [\$1.3M] Plans and design for master planning to include infrastructure, water, sewer, and internal/external transportation; engineering (TOD Strategic Plan Project).

[Not Funded]

[Funded]

- 12. UOH700-UH-West O'ahu, Road B Entry Plaza FY2024, \$5.5M [Not Funded] Construction of Road B Entry Plaza in University District Lands (TOD Strategic Plan Project).
- 13. HB 1185/SB 1191–Relating to Transit-Oriented Development [Funded Through Budget Bill, HB 300, CD1] Authorizes the issuance of general obligation bonds for statewide planning and coordination for transit-oriented development projects identified in the state strategic plan for transitoriented development. Effective 7/1/3000. (HD1).

2.6 Policy, Program, and Resource Recommendations for TOD Implementation

(6) Recommend policy, regulatory, and statutory changes, and identify resource strategies for the successful execution of the strategic plan. [HRS § 226-63(b)(6)]

The TOD Council provides a forum to consider and advance policy, program, and regulatory tools and resource strategies to support successful TOD planning and implementation statewide. Council members and staff monitor and advocate for TOD-related legislative proposals and TOD funding requests, educate members and policymakers on models and best practices to contribute to a more TOD-supportive environment, and undertake research or studies to establish appropriate policies and program tools for effective TOD implementation.

2.6.1 Legislative Proposals for TOD-Related Policy and Program Supports

During the 2023 Legislative Session, the TOD Council reviewed, discussed, and monitored approximately 29 measures related to TOD, including appropriations bills with requests for funding for TOD projects and TOD program support.

Key measures tracked in the 2023 Legislative Session include the following:

| HB 300, HD1, SD1, CD1, which appropriates funds for the operating a | and capital improver | nent |
|---|----------------------|------|
| budget of the Executive Branch for fiscal years 2023-2024 and | 2024-2025 (CD1). | The |
| Executive Budget was enacted as Act 164, SLH 2023. It included: | | |
| Iwilei Infrastructure – Design and Construction | [\$25M] | |
| UH West Oahu Phase 1 University District Lands Infrastructure | [\$35M] | |
| East Kapolei Infrastructure Implementation Master Plan | [\$500K] | |

<u>HB1363</u>, HD3, SD2, which extends the period within which a county may adopt a surcharge on state tax, under certain conditions, from 3/31/2019 to 12/31/2023. Authorizes, in certain instances, the use of county surcharge revenues for housing infrastructure in counties having a population of 500,000 or less. Temporarily authorizes counties that have previously adopted a surcharge on state tax to amend the uses of the surcharge (CD1). The proposal was enacted as Act 48, SLH 2023.

<u>SB1295, SD2, HD1</u>, which proposes amendments to the Constitution of the State of Hawai'i to expressly provide that the legislature may authorize, by general law, political subdivisions, such as counties, to issue tax increment bonds and to exclude tax increment bonds in calculating the debt limit of the political subdivisions (HD1). (Not enacted)

HB1185, HD1, which authorizes the issuance of general obligation bonds for statewide planning and coordination for transit-oriented development projects identified in the state

strategic plan for transit-oriented development. Effective 7/1/3000 (HD1). (Not enacted; included in Act 164)

<u>SB1100, SD1</u>, which proposes amendments to the Constitution of the State of Hawai'i to expressly provide that the Legislature may authorize the Counties to issue tax increment bonds. (Not enacted)

<u>HB1206, HD2</u>, which Requires the department of accounting and general services to establish a state permit pilot program to process building and infrastructure permits for construction of state-owned buildings, state roads and highways, and other construction on state lands. Appropriates funds. Effective 6/30/3000 (HD2). (Not enacted)

2.6.3 Presentations on Models / Best Practices for TOD Design, Development, Implementation

As opportunities arise, TOD Council members are presented with information on practices and approaches that promote TOD-supportive policies and regulations; resources, mechanisms, and approaches that could be applied to address barriers to successful statewide TOD planning and implementation; or serve as models for individual TOD project implementation. Presentations made to the TOD Council in 2023 are summarized below.

Kahului Civic Center Mixed-Use Complex Public Library Integration Study Stacey Aldrich, Hawai'i State Public Library System (HSPLS); Brian Isa, Department of Acccounting and General Services (DAGS); Phil Camp, hi*arch*y Ilp; Joe Bower, Leo A. Daly

The presentation provided information to TOD Council members on potential integration of a new Kahului Public Library in the DAGS civic center development.

The integration study co-located the new public library, DOE adult school offices and structured parking on a site with HHFDC housing and the Central Maui Transit Hub. The team considered how the library would fit into the neighboring community in terms of bus service, pedestrian connectivity, public amenities (nearby schools, shopping centers, healthcare facilities, etc.), and surrounding residential homes. Some of the objectives guiding the study included:

- Increase the library's visibility and program space while remaining on the ground floor.
- Spaces to be flexible since program needs change over time.
- Provide the community with various collections, resources, high-speed internet, and a community meeting space.
- Direct pedestrian connection from the transit hub to the civic center, with a pedestrian bridge that connects the parking structure to the civic center.
- Optimize public amenities and open space. The first floor of the parking structure is designed for use as a farmers' market or festivals on the weekends. Structured parking is provided with a 25 percent reduction in stalls due to the transit hub.
- Required space needed: library, 19,000 square feet; adult school, 7,000 square feet; and parking structure, 176 stalls.



The DAGS civic center portion will be developed separately from HHFDC's housing development. HHFDC has selected a developer for the housing project. They will be required to collaborate with DAGS and HSPLS to prepare an integrated site plan.

Slides for this presentation are included in a PDF posted at: https://files.hawaii.gov/dbedt/op/lud/20230421%20TOD%20Mtg/04-KahuluiPublicLibraryStudy_TODPresentation.pdf

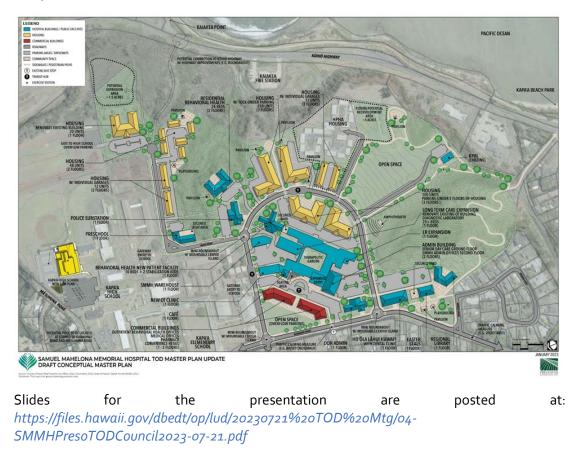
Samuel Mahelona Memorial Hospital (SMMH) TOD Master Plan Update and Programmatic EIS

Representative Nadine Nakamura, House of Representatives, Lance Segawa, Hawai'i Healthcare Systems Corporation (HHSC), and Kimi Yuen, PBR Hawai'i

The presentation provided information to TOD Council members on master planning efforts to transform the hospital campus into a wellness community utilizing TOD elements anchored by a modernized Samuel Mahelona Memorial Hospital (SMMH). The updated master plan focused on the integration and use of adjacent State lands and broader community input. The conceptual plan features elements like mixed-use, a compact community, connectivity, walkability, transit, and green space. The new community served by bus transit with affordable housing, public facilities, and other uses including those with revenue-generating potential.

The revised plan incorporated the 2020 SMMH Master Plan priorities of senior care, behavioral healthcare, and affordable housing along with Smart Growth principles. The project started as a way to generate additional revenues for hospital expansion and operations. Now, it will complement the healthcare and housing needs of the community.

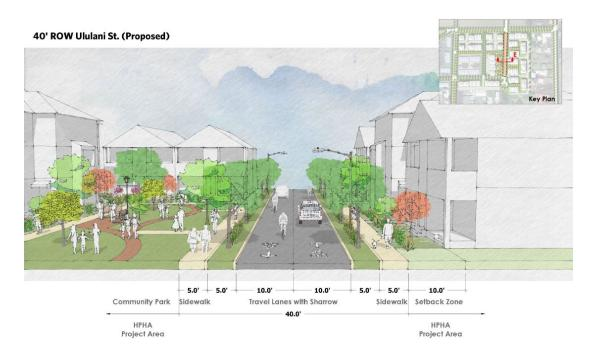
PBR Hawai'i is currently working on the Programmatic EIS, which is expected to be completed in late summer 2024.



Lanakila Homes and County of Hawai'i Multi-Modal Transportation Project Kevin Auger, Hawai'i Public Housing Authority (HPHA); HDR Architecture; Mike Packard, SSFM International

TOD CIP Planning Grants allow agencies to conduct pre-planning "due diligence" analysis to find out what is possible on the site before proceeding with an expensive and lengthy master plan process. The Lanakila site is about 30 acres, with a 10-acre vacant portion. HPHA explored whether the County's goal of 250 affordable housing units is possible in terms of infrastructure, demographic needs, density models, and transportation. The site has soil contamination, so site design and remediation issues needed to be explored before investing heavily in the project. The study looked whether the area has enough sewage, electricity, road, and parking capacity for the new housing units. They also reviewed zoning, open space, etc. requirements. The County Department of Water Supply confirmed there is sufficient water in the area.

As a joint project with the County of Hawai'i Mass Transit Agency, the study considered how a multi-modal transportation options could be promoted at the site. The effort was to build on the County transportation network plan and County of Hawai'i Street Design Manual. With increased density, there is a need for increased pedestrian connectivity on the site and potential for a transit center in the future near the existing community center. Various roadway designs, multi-modal features, transit access, and landscaping were considered. They would like to ensure connectivity throughout the neighborhood.



Slides for the presentation are posted at:

https://files.hawaii.gov/dbedt/op/lud/20230120%20TOD%20Mtg/03b-2023-20-01_Lanakila%20Homes_TODCommitteeRev1.pdf

Līhu'e Civic Center Mobility Plan

Jodi Higuchi Sayegusa and Alan Clinton (County of Kaua'i); Ezra Pincus-Roth, AICP, Nelson/Nygaard Consulting Associates

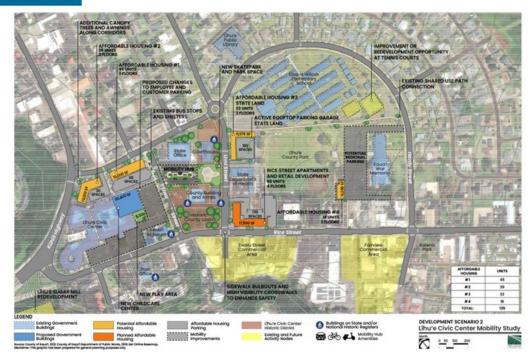
In Kaua'i's general and community plans, Līhu'e is designated a major growth area. About 4,000 units are planned for the general area to help meet the affordable housing needs of the residents. With this growth, trip demand is expected to increase in the future. According to the Līhu'e Civic Center Mobility Plan findings, the County has several hurdles to overcome. Currently, only 1 out of 8 commuters choose a transportation mode other than a car. For people who prefer walking, much of the area lacks consistent and safe sidewalks and bike paths.

The mobility plan proposes several action items.

- Require Transportation Demand Management (TDM) for all new developments.
- Set parking utilization targets at about 85 percent.
- Create a Parking Benefit District.
- Encourage shared parking.
- Invest in bus drivers and operations staff.
- Eliminate barriers to shared mobility spaces.

In the future, Līhu'e town core residents will be able to enjoy living, working, and getting around easier and safely. The study was funded by the FY2021 TOD CIP Planning Grant from OPSD. For details, please view the video recording of the presentation (starting at 17 minutes 22 seconds):

https://files.hawaii.gov/dbedt/op/lud/20231117%20TOD%20Mtg/GMT20231117-193639_Recording_1920x1200.mp4



DESIGN RECOMMENDATIONS

2.7 Assemble Fiscal and Demographic Information

(7) Assemble accurate fiscal and demographic information to support policy development and track outcomes. [HRS § 226-63(b)(7)]

The TOD Council monitors fiscal conditions relative to rail and TOD projects and demographic information relative to housing in the course of TOD Council discussions, PIG tasks, and project update reports. The Council will continue to incorporate fiscal and demographic data into its recommendations for policy and project implementation.

2.8 Models for TOD Collaboration and Initiatives

(8) Consider collaborative transit-oriented development initiatives of other states that have demonstrated positive outcomes. [HRS § 226-63(b)(8)]

OPSD and HHFDC staff routinely scan, monitor, and research other TOD initiatives and development projects—whether they are in Hawai'i, in other states or jurisdictions on the mainland, national, or international—for best practices that could advance and support the work of the TOD Council and contribute to successful implementation of TOD statewide. As TOD planning and implementation proceeds, this support work will continue, and new information will be brought to the TOD Council as opportunities allow.

3 PLANNED ACTIVITIES FOR 2024

Planned and proposed activities and tasks for the TOD Council and TOD support staff for the next fiscal year and beyond are organized by the four strategy components of the *TOD Strategic Plan* below.

- <u>TOD Project Support</u>. Actions and investments at the TOD project-level to facilitate TOD project implementation.
- <u>Regional Project Support</u>. Actions and investments for projects at the regional or area-wide level that are needed to facilitate individual TOD project implementation, such as infrastructure delivery.
- 3. <u>TOD Implementation and Investment Tools</u>. Analysis and actions to create a TOD-supportive environment through the refinement and establishment of policy, regulatory, and program tools as well as financing tools and strategies that would facilitate and enhance effective TOD implementation.
- State TOD Program Support and Administration. Actions and tasks to sustain multi-agency, multisector collaboration around TOD statewide and the coordination and facilitation of TOD initiatives statewide.

The TOD Council work plan for calendar year 2024 includes the following activities.

3.1 Support TOD Project Implementation

<u>Support for TOD CIP-funded Projects</u>. OPSD TOD staff will continue to oversee the disbursement of FY24 CIP funds to the three projects selected for funding. OPSD will also participate in projects funded by prior TOD CIP Planning grants that will be active in 2024, facilitating project implementation as needed and monitoring and reporting project progress to the TOD Council.

Strategic Plan and Project Facilitation and Updates. OPSD TOD staff will continue to monitor and facilitate project discussions and coordination as needed for the TOD projects in the *TOD Strategic Plan*. TOD staff will begin reviewing the *TOD Strategic Plan* to determine what updates it may need, including revisions that incorporate the results of the State/county TOD Pilot Area work that the county PIGs worked on in 2023. OPSD TOD staff also plans to work on moving the *TOD Strategic Plan* and the TOD Project Fact Sheets to a web-based format.

<u>OPSD Review of State TOD Conceptual Plan Documents</u>. As projects proceed, OPSD will review and provide comments on State TOD project plans during a project's EA/EIS public comment period, as required by statute.

3.2 Support Regional or Area-Wide Project Implementation

Participation in Other Region-Serving TOD-related Initiatives. TOD program staff will provide input to and monitor region-serving projects that have strong TOD components, including the following:

- State Iwilei Infrastructure Master Plan and EIS
- Samuel Mahelona Memorial Hospital Master Plan Update and EIS
- New Aloha Stadium Entertainment District Project
- HPHA Ka Lei Momi Projects, including Pu'uwai Momi Redevelopment
- Pahoa Transit Hub/Pahoa Library Co-Location Study
- Kailua-Kona Transit Hub/State Civic Center Project

• County of Kaua'i Lihue Civic Center Redevelopment Feasibility Study

Maui Wildfires Recovery. In response to the devastating wildfires in Maui, OPSD''s TOD staff will be assisting with the Community Planning Recovery Support Function. While the parameters of the support are still being determined, it is likely that it will be linked to the TOD CIP West Maui TOD Community Corridor planning effort.

East Kapolei TOD Infrastructure Planning Implementation Master Plan. OPSD, HCDA and partner agencies will identify public and private backbone infrastructure improvements required to support the full build-out of TOD in the East Kapolei area. The project will include recommendations for funding and delivery of the needed infrastructure. An RFP was issued in October 2023. The project is expected to start in early 2024.

3.3 Development of TOD Support Tools and Resources

<u>Research and Advocacy for Tools</u>. The TOD Council will continue to serve as a forum to create and advocate for a more TOD-supportive environment, which would include promotion of use of critical TOD support tools, including legislation as may be needed for:

- 1. Establishment of an institutional framework for TOD project implementation, P₃, and other alternative project delivery systems, including support for legislative proposals;
- 2. Expansion of funding and financing tools for TOD and TOD infrastructure and Community Facilities District or similar mechanisms;
- 3. Expanded use of value capture financing tools, including TIF; and
- 4. Increasing housing opportunities in TOD areas.

<u>TOD Infrastructure Financing and Delivery Strategy</u>. The final Phase 4 Report of the TOD Infrastructure Financing and Delivery Strategy will be completed in December 2023. The study identifies short- and long-term measures that could facilitate effective use of financing tools and value capture opportunities to deliver TOD infrastructure and unlock housing construction. OPSD will assist the TOD Council in advancing measures recommended as needed upon completion of the project.

Best Practices for Affordable Housing (YIMBY Working Group). The TOD Council co-chairs serve on a statewide working group established pursuant to Act 305, SLH 2022, the "Yes in My Backyard Act." The working group is staffed by HHFDC. The working group is to (1) foster increased interagency coordination on housing and zoning issues, (2) raise awareness of State and county efforts to reduce barriers to affordable housing development, and (3) propose legislation to help reduce barriers to development. OPSD TOD staff will monitor the work and recommendations of the working group as they might apply and be implemented in TOD efforts statewide to spur increased production of—as well as the maintenance of—higher-density, affordable housing stock in TOD areas.

Review of FY 2024 TOD CIP Budget Requests. The TOD Council will be reviewing proposed TOD-related CIP budget requests and make recommendations for funding requests that advance identified and priority TOD projects in the 2024 legislative session.

Monitoring and Review of TOD-related Legislation. OPSD anticipates a bill will be introduced in the 2024 legislative session to amend the State constitution to enable county use of tax increment financing to finance public infrastructure needed to support development in planned TOD areas. OPSD will provide supportive testimony for this measure as it provides a means to pay for the

large upfront costs of public infrastructure and reduce barriers to TOD project implementation. During the 2024 legislative session, OPSD and the TOD Council will review proposed bills for their impact on agency projects and activities, as well as bills that propose TOD-supportive policies and program tools. Testimony will be prepared as needed for submittal, as delegated by the TOD Council, by the TOD Council Co-Chairs. The Council and TOD staff will follow-up as needed on any TOD-related legislation enacted.

<u>Other Initiatives—Opportunity Zones</u>. OPSD staff continues to collaborate with DBEDT BDSD and its partners as needed to facilitate TOD project access to Opportunity Zone funds and funding opportunities. With the introduction of congressional legislation to extend the Opportunity Zone tax credits, there could be more interest in investing in capital and business opportunities in TOD projects in the OZ census tracts.

3.4 Provide State TOD Program Support and Administration

OPSD Support for TOD Council Meetings and Responsibilities. OPSD staff will continue to provide administrative support for the TOD Council and support existing and new initiatives as resources allow. The TOD Council has seven scheduled meetings in calendar year 2024. The meetings will be conducted both in-person and with interactive conferencing technology.

TOD Alignment Between the State and Counties. As discussed earlier, one of the key program initiatives of 2024 will be the alignment of State and county TOD efforts to allow for more leveraging of funding and greater cooperation on TOD projects that include affordable housing and mixed-use development.

Project Management Tools and Metrics. OPSD staff intends to pursue, as workload and resources allow, the development of data tools to monitor TOD project implementation, as well as performance metrics to monitor and assess project implementation and the alignment of TOD implementation with the key principles for State investment in the *TOD Strategic Plan*.

TOD Engagement Strategies. OPSD will continue to research and consult with State and county TOD agencies on improving the approaches and methods by which community stakeholders, including community-based organizations, can be engaged in ensuring equitable outcomes in communities where TOD could be both disruptive and transformative for existing residents and businesses.

Appendix A. State and County Priority TOD Projects: Project Status and Funding

Project costs, funding, and timeframes are based on information reported to the TOD Council as of December 2023. Funding requests where known are italicized.

State and County Priority TOD Projects, State TOD Strategic Plan as updated

| | Proj ID | Agency | TOD Station or Area | Project | Area (Acres) | Proj Phase | FY21 \$ ('000s) | FY22 \$ ('000s) | FY23* \$ ('000s) | FY24 ('000s) | 2023 Project Status |
|---|------------|--------|---|--|-----------------|--------------|--------------------|---------------------------|-------------------------------|------------------------|--|
| in a state of the | 0-01 | DHHL | Kualakai (E Kapolei) | Kauluokahai Increment II-A, Multi- Family/Commercial | 33 | Pre-Planning | | 14,000 5,132 (por) | | | 2022 Legislature appropriated \$5.132M to DHHL East Kapolei TOD & broadband. TOD Project is still on hold: AGs working on Land Court issues; Red Ilima (Abutilon Menziesii) license expired, working with DOFAW to reissue. TOD projects may be delayed after receiving the \$600 million in 2022. These projects have to be prioritized. They anticipate at least 150 units, but it will be determined by the developers. They have the sewer capacity for entire Ka'uluokaha'i development. Received \$14M from Act 279 in 2022. |
| 1 | 0-02 | UH | Kualakai (E Kapolei), Keoneae (UHWO) | UH West Oahu University District | 168 | Planning | | | <i>10,000</i> 250 | | Awarded FY23 TOD Planning grant for Non-Campus Lands Development Feasibility Study. UH to issue RFP for the 30-acre property in the University District lands. Urban design plan is underway. For the development feasibility plan, MOU and Delegation of Authority completed. Next is Request for Release of funds. The site is about 200 acres, so the buildout will be done in phases. UH is making a portion available on the makai side of the Keone'ae Station for a mixed-use development Working with the School Facilities Agency and HHFDC on an RFP and planning further studies on a 10-acre parcel located makai of the recently constructed Ho'omohala Avenue or Road "B" (next to Keone'ae HART Station). UH is working with HCDA, and HHFDC to fund/develop onsite infrastructure for about 20 acres. |
| | 0-03 | UHWO | Kualakai (E Kapolei), Keoneae (UHWO) | UH West Oahu Long Range Development Plan | 500 | Planning | | 125 | | | Coordinating with DOT on Farrington Hwy widening project. Awarded FY22 TOD Planning grant for Urban Design Plan Update for Non-Campus Lands; Consultant work started in 2022. |
| East Kapolei | 0-04 | UHWO | Kualakai (E Kapolei), Keoneae (UHWO) | UH West Oahu TOD Infrastructure | | Planning | | | | 35,000 | \$35M Legislative appropriation to HCDA for FY24. |
| Ĵ | 0-05 | UHWO | UH West Oahu, LCC, HCC | UH West Oahu Multi-Campus Housing (Faculty/Student/Staff) | | Planning | | | | | A market study is being conducted for student housing on a different parcel along Ho'omohala Avenue. |
| 1 | 0-06 | DLNR | Keoneae (UHWO) | East Kapolei Master Development Plan | 175 | Planning | | 300 | | | Contract awarded for preparation of EIS/NTP issued; initiating development of EISPN, update of market studies & master plan refinement. Awarded FY22 TOD Planning grant for preparation of urban design plan for TOD parcel. Master plan has been completed. EISPN published in October 2022. Subcontractor is starting work on conceptual urban design plan. The draft EIS will be published by 2024. |
| 1 | 0-07 | DOE | Honouliuli (Hoopili) | East Kapolei High School | 45 | Planning | | | 100 (P) 355,000 (fed | | Undertaking environmental review & community engagement phase for design; road access will depend on final design for Farrington Hwy widening project. \$15 million (SFA) for design and construction approved in 2023. This includes ground and site improvements, equipment and appurtenances. |
|) | 0-38 | HDOT | Honouliuli (Hoopili) | Farrington Highway Widening | 45 | Design | 100,000 | 25,000 | 20,000 (L) 75,000 (C) | | Three-lane highway with one shared turn lane; provides room for bike lane & pedestrian walkways & avoids relocation of utilities. Notice to Proceed issued in February 2023. DOT has the rights of entry to nine parcels. Seven are outstanding. They also have long lead construction items with Board of Water Supply waterline materials and Hawaiian Electric Company custom-steel poles. Construction will begin in March 2024 with completion in July 2026. |

State and County Priority TOD Projects, State TOD Strategic Plan as updated

| | Proj ID | Agency | TOD Station or Area | Project | Area (Acres) | Proj Phase | FY21 \$ ('000s) | FY22 \$ ('000s) | FY23* \$ ('000s) | FY24 ('000s) | 2023 Project Status |
|----------------|------------|-----------|--|---|-----------------|--------------|--------------------|--------------------|----------------------|-----------------|--|
| | 0-40 | HCDA | Kualakai (E Kapolei), Keoneae (UHWO), Honouliuli (Hoopili) | East Kapolei Neighborhood TOD Parking Infrastructure Plan | | Pre-Planning | | | | | Incorporated in TOD Strat Plan in Sept 2022. Parking needs to be evaluated in East Kapolei Infrastructure Implementation Master Plan Project. |
| | 0-09 | HHFDC/DAG | Waipahu Transit Center | Waipahu Civic Center TOD Project | 10 | Pre-Planning | | | | | No change in status. |
| | 0-10 | HPHA | Waipahu Transit Center | Hoolulu and Kamalu Redevelopment | 3.78 | Pre-Planning | | | | | No change in status. |
| | 0-11 | UH-LCC | Leeward Comm College | UH Leeward Community College TOD Master | 50 | Pre-Planning | | | | () | No update. |
| | 0-12 | HPHA | Pearl Highlands | Hale Lauli ma Homes | 4 | Planning | | | | 250 | Awarded FY24 TOD CIP Planning Funds. Part of the Ka Lei Momi Project. |
| Halawa-Stadium | 0-13 | SA/DAGS | Halawa | Aloha Stadium Redevelopment / Ancillary Development (NASED) | 99 | Planning | | 170,000 | 350,000 (P/D/C/E) | | EIS accepted Sept 2022. Project will be a design-build-operate-maintain-contract delivered as one integrated public-private partnership (P3) project. \$350 million in G0 bond funding for CIP and \$50 million in general funds were approved in 2022. From the \$400 million appropriated, \$350 million will be provided to the NASED developer as a State contribution to the design and construction of the new stadium. Completed two market sounding efforts and incorporating all of feedback from industry. Developer will design, build, operate, and maintain the the stadium and development real estate portion. They need to generate own revenue to finance it. |
| Halawe | 0-14 | HPHA | Halawa | Puuwai Momi Homes/Conceptual Master Plan | 12 | Planning | | 400 | | | S200K for conceptual master planning earmarked from 2017 NASED funding; initial conceptual plan alternatives for housing redevelopment; possible concurrent redevelopment with future phases of NASED. Awarded FY22 TOD CIP Planning grant for master planning & environmental review; procurement of consulting services pending release of funds. City received approval for Phase 1 environmental site assessment (ESA) for site with City EPA brownfields grant money; City consultant on board to do ESA for HPHA. Part of the Ka Lai Momi (Redevelopment) Project. |
| | 0-15 | DHHL | Lagoon Drive, Middle | Moanalua Kai Conceptual Plan | 14 | Pre-Planning | | | | | Feasibility report completed Sep 2019; no change in status. |
| | | PSD/DAGS | Middle St., Kalihi | Oahu Community Correctional Center (OCCC) Site Redevelopment | 16 | Planning | | | 15,000 | | Redevelopment of OCCC at the new Halawa facility requires relocation of DOA quarantine facility from Halawa site. \$10 million approved by the Legislature in 2023 to complete a due diligence and plans for new facility, including consideration of lease buyback options. |
| | 0-17 | НРНА | Kalihi | Kamehameha and Kaahumanu Homes | 23 | Planning | | | 350 | | Kamehameha and Kaahumanu Homes awarded FY23 TOD CIP Planning Funds for master planning for both properties. Two projects combined in Nov 2022. HPHA request for delegation/release of funds pending. Part of Ka Lei Momi Project. |
| | 0-41 | НРНА | Kalihi | Kuhio Park Terrace Low-Rises and Kuhio Homes | 10 | Planning | | | | | Incorporated in State TOD Strat Plan Nov 2022. Initiating Phase 2 activities for redevelopment of Kuhio Park Terrace properties. Michaels Organization is their development partner. They are submitting an application for financing to HHFDC for the first phase (304 units). The 201H application was approved in November 2022. |
| m | 0-19 | DHHL | Kapalama | Kapalama Project Conceptual Plan | 5 | Pre-Planning | | | | | Feasibility report completed Sep 2019; tenant lease expires in 2045; Conceptual planning report presented to the Hawaiian Homes Commission in August 2020; no change in status. |

| Proj ID | Agency | TOD Station or Area | Project | Area (Acres) | Proj Phase | FY21 \$ ('000s) | FY22 \$ ('000s) | FY23* \$ ('000s) | FY24 ('000s) | 2023 Project Status |
|------------|----------------|------------------------|---|-----------------|--------------|--------------------|--------------------|---------------------|-----------------|---|
| 0-20 | UH HCC | Kapalama | UH Honolulu Community College TOD Study | 23 | Pre-Planning | , , | | · · | | TOD Study completed Mar 2019; no update. |
| 0-21 | НРНА | Kapalama | School Street Administrative Offices Redevelopment | 12 | Plan/Design | 2,500 | 40,000 | | | State EIS completed 2017; 201H applic approved Nov 2020; LIHTC funds approved by HHFDC in Oct 2021. Building plans and subdivision are being processed by DPP. Highridge Costa was selected as the new development partner. Believes the first phase (250 units) should start in August 2023. |
| 0-39 | HHFDC | Iwilei, Kapalama | State Iwilei Infrastructure Master Plan | 34 | Planning | | | | 25,000 | Consultant study of infrastructure requirements for affordable housing in area underway; EISPN issued in March 2022; completion of EIS in 2023. Infrastructure master plan completed in April 2023. \$25M for design and construction of priority projects included in FY24 for HCDA budget. |
| 0-22 | НРНА | lwilei | Mayor Wright Homes Redevelopment | 15 | Planning | | | | | State EIS completed; NHPA/NEPA clearance pending; completing master planning & design work to move project forward. Identified as the highest priority in the Ka Lei Momi Project. |
| 0-23 | HHFDC/DAG S | lwilei | Liliha Civic Center Mixed-Use Project | 4 | Planning | | | | | Preliminary master planning of site, preparing site plan & cost estimates; preparation of EIS in 2022 concurrent with State Iwilei Infrastructure Master Plan EIS. Liliha Civic Center/Iwilei Infrastructure Master Plan EISPN published in March 2022. Consolidated master plan for Iwilei-Kapalama Infrastructure and Liliha Civic Center Master Plans almost complete and will be published at the same time in 2023. |
| 0-24 | НРНА | lwilei | Kalanihuia Homes | 2 | No Plans | | | | | Withdrawn from Strategic Plan in 2023. No plans for redevelopment of existing multi-family high-rise complex. |
| 0-25 | HHFDC | Kakaako | 690 Pohukaina | 2 | Planning | | | | | Site plan to include housing & elementary school. EISPN published in March. Highridge Costa was approved by the HHFDC Board; 625 units for households earning 30 — 120% AMI. Board approved (funding) in November 2022. LIHTC and Tier 2 Rental Housing Revolving Funds will be used to finance the project. HHFDC is planning to convey within one year 28,000 square feet to the DOE for a new public school. Executed development agreement with developer. Delivery of units in 2027. |
| 0-26 | DOE/HHFDC | Kakaako | Pohukaina Elementary School | 2 | Planning | | | | | HHFDC-DOE MOU executed for joint housing & school development project; working with HHFDC on school programming requirements. |
| 0-27 | HCDA | Kakaako, Civic Center | Nohona Hale | 0.24 | Completed | | | 5 | 9 | Completed 2020; 111 units fully occupied; 30-60% <code>AM1;</code> total dev cost \$51.425M. |
| 0-28 | HCDA | Kakaako | Ola Ka Ilima Artspace Lofts | 0.69 | Completed | | | - | | Completed 2020; 84 units fully occupied; 30-60% AMI; total dev cost \$51.39M. |
| 0-29 | HCDA | Ala Moana | Hale Kewalo Affordable Housing | 0.62 | Completed | | | | | Completed 2019; 128 units fully occupied; 30-60% AMI; total dev cost \$60.82M. |
| 0-30 | HHFDC/JUD | Ala Moana | Alder Street Affordable Rental Housing/Juvenile Service Center (Hale Kalele) | 1.5 | Completed | 87,600 | | | | Project completed; opening in May 2022; occupancy underway. Judiciary construction completed in 3rd quarter 2022. HHFDC executed a lease with the Judiciary to convey the Juvenile Service Center portion. |
| 0-31 | HPHA | Ala Moana | Makua Alii & Paoakalani | 9 | Pre-Planning | | | | | No change in status. |

State and County Priority TOD Projects, State TOD Strategic Plan as updated

State and County Priority TOD Projects, State TOD Strategic Plan as updated

| Proj ID | Agency | TOD Station or Area | Project | Area (Acres) | Proj Phase | FY21 \$ ('000s) | FY22 \$ ('000s) | FY23 * \$ ('000s) | FY24 ('000s) | 2023 Project Status |
|------------|-----------|------------------------|---|-----------------|--------------|--------------------|---------------------------|-----------------------------|-----------------|--|
| 0-32 | HHFDC/CCH | Iwilei, Kapalama | lwilei-Kapalama Infrastructure Master Plan | 581 | Planning | 500,000 | | | | City-led I/K Needs Assessment & Traffic Study completed; City working with HHFDC on follow-up State Iwilei Infrastructure Master Plan, and OPSD on TOD Infrastructure Finance Study. Kalihi Complete Streets in planning. I/K Drainage Study to alleviate Liliha St flooding in Dole Cannery area at 90% complete. Waiakamilo Road Trunk Sewer project completed in 2021. Hart/Waiakamilo Rd replacement sewer in design. Aawa WW Pump Station improvements project in planning. |
| 0-33 | ССН | Pearlridge | Pearlridge Bus Center/TOD Project | 3 | Plan/Design | 130,000 | | | | Land acquisition complete; EA, planning & design in process. SMA permit complete Construction funds allocated; prep for construction in 2022-23. Planning for long- term TOD RFP. |
| 0-34 | ССН | Kapalama | Kapalama Canal Catalytic Project/Linear Park | 19 | Design | 175,000 | | | | Kapalama Canal FEIS & concept design completed. Dredging planning & design proceeding. Seeking funding for design/construction of park/trails & sea level ris adaptation strategies. Waiting to hear on a Hawai'i Emergency Management Agency (HIEMA), Building Resilient Infrastructure and Communities (BRIC) grant application tohelp quailify for federal funding. |
| 0-35 | ССН | Chinatown | Chinatown Action Plan | | EA/Design | | 7,000 | | | The 21 actions are in various stages of implementation. Kekaulike Mall Improvements EA & design complete; street repaving completed & bulbouts mad permanent. Kekaulike Mall construction started and is expected to be completed in late 2023. |
| 0-36 | ССН | Waipahu Transit Center | Waipahu Town Action Plan | | Planning | | | | | Hikimoe St transit center construction completed. Flood analysis conducted for area; should help with redevelopment planning. Complete Streets improvements on area streets. |
| 0-37 | ССН | Kakaako | Blaisdell Center Master Plan | 22 | Planning | | | | | Master Plan completed. Some short-term and mid-term improvements under wa |
| K-01 | DAGS/COK | Lihue | Lihue Old Police Station/Civic Center TOD Proof of Concept | 1 | Pre-Planning | | | | | DAGS contract awarded to UHCDC for TOD proof of concept work to determine optimal use of site & other State parcels in area; discussion with potential stakeholders, preliminary concepts to begin early 2023. Planning to do outreach to all stakeholders to develop a master plan. |
| K-02 | COK/KHA | Lihue | Pua Loke Affordable Housing | 2 | Completed | | | | | Completed. Units fully occupied. Provided 53 workforce housing units. |
| K-14 | СОК | Lihue | Lihue Civic Center Redevelopment | 9 | Planning | | 350 | | | Awarded FY22 TOD Planning grant for conceptual master plan. Study underway. |
| K-15 | сок | Lihue | Lihue Civic Center Mobility Plan | 12 | Planning | 250 | | | | Awarded FY21 TOD Planning grant for mobility plan. Completed November 2023 |
| К-03 | COK/KHA | Koloa | Koae Workforce Housing Development | 11 | Completed | | | | | Construction of 134 units complete; all units leased. |

State and County Priority TOD Projects, State TOD Strategic Plan as updated

| | Proj ID | Agency | TOD Station or Area | Project | Area (Acres) | Proj Phase | FY21 \$ ('000s) | FY22 \$ ('000s) | FY23* \$ ('000s) | FY24 ('000s) | 2023 Project Status |
|---|------------|-------------------|------------------------|---|-----------------|--------------|--------------------|--------------------|---------------------|-----------------|--|
| * | | COK/KHA/H HFDC | Eleele | Lima Ola Workforce Housing Development | 75 | Construction | | | | | Infrastructure for Phase 1 (155 units) completed. RFPs have been published for a of the multi-family lots and development rights awarded for three projects. One 40-unit senior housing project. Building permits have been submitted and groundbreaking is expected in early 2023. Second is 45-unit workforce housing rental project; same developer and schedule for development. County will develop a 26-unit supportive rental housing project utilizing the State 'Ohana Zone Program; will house homeless individuals with onsite supportive services. RFP published to construct 38 single family homes to dose out phase 1. Housing Agency has submitted permits to build a community center & public park to serv current and future phases. NTP for construction and engineering drawing for phase 2 pending; should provide another 120 units. 600 new homes expected at total buildout. |
| k | (-05 | ИН КСС | Puhi | UH Kauai Community College LRDP/Student Housing | 197 | Pre-Planning | | | | | Kauai CC is conducting a survey to identify the need and feasibility for housing. |
| k | (-06 | СОК | Hanapepe | Hanapepe Infill Redevelopment | | Pre-Planning | | | | | No change in status of project. West Kauai Community Plan provides goals & objectives for incremental residential infill development & live/work spaces in th town center, as well as transportation to support safe connections between neighborhoods & towns. |
| k | (-07 | COK/DPW | Hanapepe | Hanapepe Complete Streets Improvements | | Design | | | | | Environmental work complete. County currently working with its consultant to complete final design for reconstructing Hanapepe Road with pedestrian facilitie Construction to start late 2024 or early 2025. |
| | <-08 | ннѕс/сок | Καραα | Samuel Mahelona State Hospital/TOD Master Plan | 34 | Planning | 550 | | 380 | 7,500 | Revision of conceptual master plan to consider adjacent State properties/facilitie underway; programmatic EIS being prepared; master plan to be completed in 20 & EIS in 2023. 2022 Legislature appropriated \$380,000 to EIS for work on entitlements (Class IV zoning permit) & determination whether to subdivide or C the lots. Funds appropriated by 2022 Legislature for State contribution to Wailu Kapaa water system improvements needed to support redevelopment, total cos \$10 million; work on infrastructure improvements to start after master plan revisions completed. Project team is working on a revised conceptual master pl and preparation of an EIS for the revised plan will follow. Funding has been secured for county area water infrastructure improvements that will support implementation of the master plan. A community workshop was held in January 2023. The revised master plan is nearing completion. Holding regular implementation meetings to discuss future users and implementation planning. |
| | (-09 | COK/DPW | Mahelona | Kawaihau/Hauaala/Mailihuna Road Complete Streets & Safety Improvements | | Construction | | | 5 | 7 | Notice to proceed issued to construction contractor; construction getting underwa improvements scheduled for completion in 2023. |
| K | (-17 | HPHA | Mahelona | Hale Nana Kai O Kea Redevelopment | | Pre-Planning | | | | 350 | Received FY24 TOD CIP Planning Funds. Alternate site for HPHA Ka Lei Momi master development agreement. |

State and County Priority TOD Projects, State TOD Strategic Plan as updated Area Proj Phase FY21 FY22 FY23* FY24 2023 Project Status Project

| Proj ID | Agency | TOD Station or Area | Project | Area (Acres) | Proj Phase | FY21 \$ ('000s) | FY22 \$ ('000s) | FY23* \$ ('000s) | FY24 ('000s) | 2023 Project Status |
|------------|----------------|---------------------------------------|--|-----------------|--------------|--------------------|--------------------|---------------------|-----------------|---|
| K-10 | COK/DPW | Koloa School | Poipu Road Safety & Mobility Projects (fka Poipu Rd Multi-modal Improvements) | | Plan/Design | | | | | Final design underway; RAISE grant award approved and received. Anticipated to get funding obligation in May 2023. Construction expected to begin in April- June 2024. |
| K-11 | COK/DPW | Maluhia Rd | South Shore Shuttle | | Planning | | | | | Included in Poipu Rd Safety Project, which recently received Federal RAISE Grant funding. Strategically located, accessible, ADA-compliant bus stops with passenger shelters are included in the project plans. Implementation/operationa budget to be defined by end of March 2022. |
| K-12 | COK/DPW | Puhi Shuttle | Puhi Shuttle | | Planning | | | | | Review of existing & proposed bus stop locations being conducted to confirm accessibility & ADA-compliance at proposed bus stop locations; service to start in 2023. |
| K-13 | COK/PD/ KHA | Kekaha-Lihue Line | Waimea 400 (fka Waimea Lands Master Plan) | 34 | Planning | | | 425 | | Conceptual master plan completed. Awarded FY23 TOD CIP Planning Funds to do master planning for affordable housing; 200 single and multi-family units expected. Kaua'i Housing Agency is scoping the project. |
| K-16 | СОК/КНА | Kilauea Gym/Anaina Hou Park-n-Ride | Kilauea Town Affordable Housing Expansion | 48 | Planning | | | 375 | | Incorporated in Strat Plan in Sept 2022. Awarded FY23 TOD CIP Planning Funds to conduct master planning for approx 200 affordable housing units. County workin on acquiring two adjacent lots totaling 50 acres next to Kilauea Town. County owns roadway lot surrounding property to be used for access road. County has CDBG-Disaster Recovery funds for portion of project cost. Kaua'i Housing Agency is scoping the project. Planning Department will be assisting Housing Agency to integrate TOD elements in scope of work plans. |
| H-01 | СОН | Κεααυ | Keaau Public Transit Hub | 4 | Pre-Planning | | | | | Will be included in consultant study of transit hubs to support COH Transit & Mult Modal Transportation Master Plan funded by \$3M COH GET. No update from last discussion held 6 months ago. |
| H-02 | СОН | Κεααυ | Keaau Public Wastewater System | | Planning | | | | | Received US EDA grant for Puna Region; Will require additional funds for final EIS design & construction. County's programmatic EIS now underway. Feasibility & site analysis for various locations in Puna District, including Keaau. |
| H-13 | СОН | Pahoa | Pahoa Transit Hub | | Planning | | 350 | | | Awarded FY22 TOD CIP Planning grant for site selection, conceptual master plan. Kick-off in July 2022; partnering w/ HSPLS to study co-location of public library w transit hub. Consultant doing site selection analysis, environmental assessment, and public meetings. Will put together a report and recommendation to purchase property, if needed. Contract amendment executed with OPSD to add \$350,000 i HSPLS funds for co-location of the Pähoa Public Library. SSFM is preparing the materials and creating a website for public outreach. Three possible sites have been identified for community feedback. The next step will be planning and design. |
| H-03 | СОН | Hilo | Prince Kuhio Plaza Affordable Housing | 7 | Pre-Planning | | | - | | No change in status. |
| H-04 | СОН | Hilo | Prince Kuhio Plaza Transit Hub | 7 | Pre-Planning | | | | | No change in status. |
| H-05 | 1200000 | Hilo | Ka Hui Na Koa O Kawili Affordable Housing | 7 | Construction | | 49,000 | | | Project funded (HTF/HOME/LIHTC/HMMF/RHRF); EAH Housing will holding a groundbreaking ceremony in February 2023. |
| | UH Hilo/HCC | 24 | UH Hilo University Park Expansion/HCC | 267 | Pre-Planning | | | | | No update. |
| H-07 | UH Hilo | Hilo | UH Hilo Commercial/Mixed Use/Student | 36 | Pre-Planning | | | | | No update. |

| Proj ID | Agency | TOD Station or Area | Project | Area (Acres) | Proj Phase | FY21 \$ ('000s) | FY22 \$ ('000s) | FY23* \$ ('000s) | FY24 ('000s) | 2023 Project Status |
|------------|-----------|------------------------|---|-----------------|---------------------|--------------------|--------------------|---------------------|------------------------|---|
| H-14 | НРНА/СОН | Hilo | Lanakila Homes/Complete Streets/Multi-Modal Improvements | 29 | Planning | 550 | | | | Awarded FY21 TOD CIP Planning grant; procuring consultant services for preparation of revised master plan for Phase III & County multi-modal/Complete Streets i mprovements; consultant selected; NTP issued. Scheduled completion in 2023. Part of the Ka Lei Momi Project. |
| H-08 | сон | Kailua-Kona | Kailua-Kona Multimodal Transportation Plan | 200 | Pre-Planning | | | 6 | | No change in status. |
| H-15 | DAGS/COH | Kailua-Kona | State Kailua-Kona Civic Center | TBD | Pre-Planning | | | | | Incorporated in Strat Plan in Sept 2022. Partnered with COH Mass Transit Agency on a 2022 TOD CIP Planning Grant Study to co-locate with Kailua-Kona Transit Hub |
| H-09 | СОН | Kailua-Kona | Kona Transit Hub (formerly Old Airport Transit Station) | 14 | Planning | | | 400 | | \$2.44M FTA funds & \$610K in COH GET funds available for site selection, design, land acquisition; site selection process underway; will need funding for EA, design construction; design & construction to start late 2023. Contracting with SSFM to work on the transit hub and base yard expansion projects, to include site selection, Title VI & environmental analyses, public meetings. Awarded FY23 TOD CIP Planning Funds to conduct a planning study to include site selection to co- locate with the State Kailua-Kona Civic Center and baseyard. County is start the planning process and will be coordinating the project with DAGS. SSFM is developing a work program. |
| H-10 | СОН | North Kona | Ulu Wini Housing Improvements | 8 | Des/Constr | | | | | ADA improvements completed July 2020; awarded FY2021 Fed CDBG funds for design & construction for laundry room expansion, certified kitchen conversion, wastewater treatment plan repairs/replacement. |
| H-11 | СОН | North Kona | Kamakana Yillages Senior/Low Income Housing | 6 | Pre-Planning | | | | | Phase 1 complete; infrastructure issues, including water supply, need to be addressed for future phases. Future development is stalled due to Commission on Water Resource Management well permit policy. Planning to issue RFP in Feb/March 2023. |
| H-12 | HHFDC/COH | North Kona | Kukuiola and Village 9 Affordable Housing | 36 | Plan/Des/ Constr | | | | 40 | Subdivision approved in July 2022 for Kukuiola Village/HHFDC project & access road; County is seeking approvals/permits for construction of the access road; received \$4.25M in HHFDC funds for design/construction of access road; received \$10M in federal funds for design/construction of Phase 1 of Kukuiola Village for emergency housing. County will be breaking ground in late January 2024 for Phase 1 of Kukuiola Village for emergency housing. Awarded FY24 TOD CIP Planning Funds. |
| M-01 | HHFDC | Lahaina | Villages of Lealii Affordable Housing | 1033 | Plan/Design | | | | | Kaiaaulu o Kukuia, formerly known as Keawe Street Apts at the Villages of Leali'i, is under construction; estimated to be completed in 4th Quarter 2024. They are in contact with DHHL to do a joint project or convey the property to them. |
| M-06 | СОМ | Lahaina-Kaanapali | West Maui TOD Corridor Plan | | Planning | 500 | | | 2 | Awarded FY21 TOD CIP Planning grant. Nelson/Nygaard is the consultant. Project is nearing completion and considering next steps to address long-term disaster recovery planning. Coming to a close with some outreach activities with the county council and other groups. |

State and County Priority TOD Projects, State TOD Strategic Plan as updated

Proj Phase FY21 FY22 FY23* 2023 Project Status Proj Agency **TOD Station** Project Area FY24 \$ ('000s) ID or Area (Acres) \$ ('000s) \$ ('000s) ('000s) M-02 HHFDC/DAG Kahului Final EA for housing & civic center uses at the parcel published May 2022; HHFDC Kahului Civic Center Mixed-Use Complex (fka Planning 200 6 Kane St AH) selected EAH Housing as the developer for housing portion. They are proposing 303 affordable living units and master planningfor the DAGS civic center portion. Delivery of living units should be FY2029. DAGS awarded FY21 TOD CIP Planning County of Maui grant for study of co-location of Kahului Public Library in civic center; contract awarded to hiarchy llp and completed. \$9 million was approved for design and construction in 2023 for civic center. M-03 COM Kahului Central Maui Transit Hub 0.5 Construction 2,300 500 Project under construction and should be completed by summer 2023 M-04 DAGS/ Wailuku Wailuku Courthouse Expansion/Civic Center 3 Plan/Design HHFDC funded preparation of a programmatic EA for former Post Office site; initial HHFDC Complex DEA published for HHFDC is being revised for publication under DAGS. \$1 million in planning funds approved in 2023. M-07 HPHA Wailuku Kahekili Terrace Redevelopment/Master Plan 3.9 Pre-Planning 225 Awarded FY22 TOD CIP planning grant for master planning & environmental reviews. RFP for pre-master planning pending. Part of the Ka Lei Momi Project. M-05 COM Wailuku-Kahului Kaahumanu Ave Community Corridor Plan Completed Plan serves as TOD Pilot Area and studies being used for TOD Infrastructure Financing Study. Five bus stops along the Ka'ahumanu Avenue and are looking into expanding the routes in Central Maui. M-08 COM Kihei-Makena South Maui TOD Corridor Plan Pending funding; South Maui CP update underway; TOD Plan to build on CP. Pre-Planning

State and County Priority TOD Projects, State TOD Strategic Plan as updated

15-Dec-23

*Fund amounts shown in italics are amounts requested or are as yet unfunded.

Page left blank