JOSH GREEN, M.D. GOVERNOR STATE OF HAWAII Ke Kia'āina o ka Moku'āina 'o Hawai'i

SYLVIA J. LUKE LT. GOVERNOR STATE OF HAWAII Ka Hope Kia'āina o ka Moku'āina 'o Hawai'i



IKAIKA ANDERSON CHAIRMAN DESIGNATE, HHC Ka Luna Hoʻokele

KATIE L. DUCATT
DEPUTY DESIGNATE TO THE
CHAIRMAN
Ka Hope Luna Ho'okele

STATE OF HAWAII DEPARTMENT OF HAWAIIAN HOME LANDS

Ka 'Oihana 'Āina Ho 'opulapula Hawai 'i P. O. BOX 1879 HONOLULU, HAWAII 96805

TESTIMONY OF IKAIKA ANDERSON, CHAIRMAN-DESIGNATE HAWAIIAN HOMES COMMISSION BEFORE THE HOUSE COMMITTEE ON JUDICIARY & HAWAIIAN AFFAIRS HEARING ON MARCH 14, 2023 AT 2:00PM IN CR 325

SB 261, SD 2, RELATING TO THE HAWAIIAN HOMES COMMISSION ACT

March 14, 2023

Aloha Chair Tarnas, Vice Chair Takayama, and members of the Committee:

The Department of Hawaiian Home Lands (DHHL) opposes this measure that requires DHHL to provide to beneficiaries of the Hawaiian Homes Commission Act, 1920, monthly accountability reports that contain certain information on leases and fiscal matters.

DHHL already prepares extensive reports on a monthly basis covering homestead lease transactions for the Hawaiian Homes Commission that can be accessed through DHHL's website. Specifically known as the Consent Agenda (section D), an example from January 2023 is attached and can be viewed at the bookmarked section "D Items" on pages 16-57: https://dhhl.hawaii.gov/wp-content/uploads/2023/01/January-17-18-2023-HHC-Packet-.pdf.

These reports include but are not limited to the following:

- Homestead Lease & Application Totals and Monthly Activity Reports
- Delinquency Report Statewide and Delinquency Ration Report by Island
- Consents to Mortgages for FHA, VA, USDA RD, HUD184A, and conventional loans
- Ratification of Loan Approvals
- Homestead Application Transfers/Cancellations
- Certification of Applications of Qualified Applicants
- Approval of Designation of Successors
- Approval of Assignment of Leasehold Interest

- Approval of Amendment of Leasehold Interest
- Approval to Issue a Non-Exclusive License for Rooftop Photovoltaic Systems for Certain Lessees

DHHL also prepares annual reports and an independent financial and compliance audit of DHHL is completed annually and can be accessed here: https://dhhl.hawaii.gov/newsroom/annual-reports/. Additionally, DHHL submits reports on non-general fund information for the funds and accounts identified in section 213 of the HHCA annually titled HHL Non-General Fund Report F37-47, DHHL Fund Structure, and HHL Non-General Fund Cost Elements F27-49 that can be accessed here: https://dhhl.hawaii.gov/reports/. For these reasons DHHL opposes this measure.

Thank you for your consideration of our testimony.

HAWAIIAN HOMES COMMISSION JANUARY 17 & 18, 2023 FACE-TO-FACE & INTERACTIVE CONFERENCE TECHNOLOGY

D – ITEMS HOMESTEAD SERVICES DIVISION

HOMESTEAD SERVICES DIVISION AGENDA

January 17, 2023

DIV.	ITEM	NO. SUBJECT
ODO/APPL. LOANS	D-1	HSD Status Reports Exhibits: A - Homestead Lease & Application Totals and Monthly Activity Reports B - Delinquency Report C - DHHL Guarantees for FHA Construction Loans
LOANS	D-2	Approval of Consent to Mortgage (see exhibit)
	D-3	Ratification of Loan Approvals (see exhibit)
APPL	D-4	Approval of Homestead Application Transfers / Cancellations (see exhibit)
•	D-5	Approval to Certify Applications of Qualified Applicants for the Month of December 2022 (see exhibit)
DO	D-6	Approval of Assignment of Leasehold Interest (see exhibit)
	D-7	Approval of Amendment of Leasehold Interest (see exhibit)
	D-8	Approval to Issue Non-Exclusive Licenses for Rooftop Photovoltaic Systems for Certain Lessees (see exhibit)
	D-9	Commission Designation of Successor – DANNY K. PALIMOO, Residential Lease No. 2231, Lot No. 161, Kewalo, Oahu
	D-10	Request for Additional Time Extension in the Matter of Commission
	טויע	Designation of Successor, POHAIKEALOHA DYMOND, Residential Lease
		No. 11042, Lot No. UNDV041, Anahola, Kauai
	D-11	Approval of Subdivision and Transfer of a Portion of Residential Lease No.
	<i>D</i> 11	2907, Lot No. 30, Nanakuli, Oahu – JACOB JOHN KU, JR.

Sample Footer 12pt. Times New Roman (Without Exhibit)

ITEM NO. D-1

(With Exhibit)

EXHIBIT A

DEPARTMENT OF HAWAIIAN HOME LANDS

January 17, 2023

TO:

Chairman and Members, Hawaiian Homes Commission

From:

Juan Garcia, HSD Administrator

SUBJECT:

Homestead Services Division Status Reports

RECOMMENDED MOTION/ACTION

NONE

DISCUSSION

The following reports are for information only:

Exhibit A:

Homestead Lease & Application Totals and Monthly Activity

Reports

Exhibit B:

Delinquency Report

Exhibit C:

DHHL Guarantees for FHA Construction Loans

January 17, 2023

SUBJECT: Homestead Lease and Application Totals and Monthly Activity Reports

LEASE ACTIVITY REPORT

Month through December 31, 2022

	As of			As of
-	11/30/22	Add	Cancel	12/31/22
Residential	8,476	0	2	8,474
Agricultural	1,091	0	0	1,091
Pastoral _	413	0	0	413
Total	9,980	0	2	9,978

The cumulative number of Converted Undivided Interest Lessees represents an increase of 540 families moving into homes. Their Undivided Interest lease was converted to a regular homestead lease.

	As of		Rescinded/ Surrendered/	As of
	11/30/22	Converted	Cancelled	12/31/22
Undivided	773	0	0	773
Balance as of 12/31/2022		•		
Awarded		1,434		
Relocated to UNDV		, ₇		
Rescinded		118		
Surrendered		6		
Cancelled		4		
Converted		540		
Balance to Convert		773		

TOAHU Kakaina Katawahine Kanehili Kapolei Kaufuokahai Kaupea Kaupuni Kewalo Kumuhau Lualuralei Malu'ohai Nanakuli Papakolea Princess Kahanu Estates Waiahade Waimanalo TOTAL MAUI Hikina Kahikhui Keokea Leialii Paukukalo Waiehu 1 Walehu 2 Waiehu 3 Walehu 3 Walehu 4 Waiohuli TOTAL EAST HAWAII Discovery Harbour Kamaoa Kaumana Kauristown Aakuu Panaewa Pijihonura Puueo Jniversity Heights Vaiakea TOTAL VEST HAWAII Ionokaia Jumuula	Lest Month 31 90 399 176 147 325 19 248 51 147 225 1,045 64 270 0 142 141 4,372 31 0 102 178 39 109 118 39 109 118 39 109 11260	0 0 0 0 0 0 0 0 0 0 0 0 0 0 0 0 0 0 0 0	0 0 0 0 0 0 0 0 0 0 0 0 0 0 0 0 0 0 0	707AL 31 90 399 176 147 324 19 248 51 147 225 1,044 64 270 0 421 714 4,370 31 0 0 102 178 39 109 113 97 591 1,260	Last Month 0 0 0 0 0 0 0 0 0 0 0 0 0 0 0 0 0 0	0	000000000000000000000000000000000000000	707AL 0 0 0 0 0 0 0 0 0 0 0 0 17 12 2 51	0 0 0 0 0 0 0 0 0 0 0 0 0 0 0 0 0 0 0	Add C 0 0 0 0 0 0 0 0 0 0 0 0 0 0 0 0 0 0	D	70TAL 0 0 0 0 0 0 0 0 0 0 0 0 0 0 0 0 0 0 0	Last Month 31 90 399 176 147 325 199 248 51 177 225 1,045 64 270 17 433 716 4,433		. LEASE. Cancel 0 0 0 0 0 0 0 0 0 0 0 0 0 0 0 0 0 0 0	33 1 1 1 2 2 1 1 1 2 2 1 1 1 1 2 2 1
Kakaina Kafawahine Kanehili Kapolei Kaupeli Kaupeli Kaupea Kaupuni Kewalo Kumuhau Lualualel Malu'ohai Nanakuli Papakolea Princess Kahanu Estates Waiahole Walanae Walmanalo TOTAL MAUI Hikina Kahikinui Keokea Leialii Paukukalo Waiehu 1 Walehu 2 Walehu 3 Walehu 4 Waiohuli TOTAL EAST HAWAII Discovery Harbour Kamaoa Kaumana Kaukaha Kurtistown Makuu Panaewa Piihonua Purueo Jniversity Heights Waiekea TOTAL	90 399 176 1477 325 19 248 51 1477 225 1,045 64 270 0 421 714 4,372 31 0 0 102 178 39 103 103 104 105 105 105 105 105 105 105 105		0 0 0 1 1 0 0 0 0 0 0 0 0 0 0 0 0 0 0 0	90 399 176 147 324 19 248 51 147 225 1,044 64 270 0 421 714 4,370 0 0 102 178 39 109 103 103 104 105 105 105 105 105 105 105 105	0 0 0 0 0 0 0 0 0 0 0 0 0 0 0 0 0 0 0			0 0 0 0 0 0 0 0 0 0 0 17 12 2 51	0 0 0 0 0 0 0 0 0 0 0 0 0 0 0 0 0 0 0	0 0 0 0 0 0 0 0 0 0 0 0 0 0 0 0 0 0 0 0	0 0 0 0 0 0 0 0 0 0 0 0 0 0 0 0 0 0 0	0 0 0 0 0 0 0 0 0 0 0 0 0 0 0 0 0 0 0	90 399 176 147 325 19 248 51 177 225 1,045 64 270 17 433 716 4,433 31 75 64 102 178 39	0 0 0 0 0 0 0 0 0 0 0 0 0 0 0 0 0 0 0 0	0 0 0 0 0 1 1 0 0 0 0 0 0 0 0 0 0 0 0 0	3 1 1 3 2 1,0 2 1,0 4 4,4 4,4
Kafawahine Kanehili Kapolei Kauluokahai Kaupea Kaupuni Kewalo Kumuhau Lualualel Malu'ohai Nanakuli Papakolea Princess Kahanu Estates Waiahole Cotalii Paukukalo Waiehu 1 Waiehu 2 Waiehu 3 Waiehu 4 Waiohuli TOTAL EAST HAWAII Oiscovery Harbour Camaoa Gaurnana Geaukaha Curtistown Aakuu Panaewa Piihonua Pureo Jiniversity Heights Vaiakea TOTAL	90 399 176 1477 325 19 248 51 1477 225 1,045 64 270 0 421 714 4,372 31 0 0 102 178 39 103 103 104 105 105 105 105 105 105 105 105		0 0 0 1 1 0 0 0 0 0 0 0 0 0 0 0 0 0 0 0	90 399 176 147 324 19 248 51 147 225 1,044 64 270 0 421 714 4,370 0 0 102 178 39 109 103 103 104 105 105 105 105 105 105 105 105	0 0 0 0 0 0 0 0 0 0 0 0 0 0 0 0 0 0 0			0 0 0 0 0 0 0 0 0 0 0 17 12 2 51	0 0 0 0 0 0 0 0 0 0 0 0 0 0 0 0 0 0 0	0 0 0 0 0 0 0 0 0 0 0 0 0 0 0 0 0 0 0 0	0 0 0 0 0 0 0 0 0 0 0 0 0 0 0 0 0 0 0	0 0 0 0 0 0 0 0 0 0 0 0 0 0 0 0 0 0 0	90 399 176 147 325 19 248 51 177 225 1,045 64 270 17 433 716 4,433 31 75 64 102 178 39	0 0 0 0 0 0 0 0 0 0 0 0 0 0 0 0 0 0 0 0	0 0 0 0 0 1 1 0 0 0 0 0 0 0 0 0 0 0 0 0	1 1 2 1 1 1 1 1 1 1 1 1 1 1 1 1 1 1 1 1
Kanehili Kapolei Kauluokahai Kaupea Kaupuni Kewalo Kumuhau Lualuralei Malu'ohai Nanakuli Papakolea Princess Kahanu Estates Waiahole Waiahaole Waiamanalo TOTAL MAUI Hikina Kahikinui Keokea Leialii Paukukalo Waiehu 1 Waiehu 2 Waiehu 3 Waiehu 4 Waiohuli TOTAL EAST HAWAII Discovery Harbour Camaoa Gaurmana Geaukaha Curtistown Makuu Vanaewa Vainehu 1 VEST HAWAII Onokaia Umuula	399 178 147 325 19 248 51 147 225 1,045 64 270 0 421 714 4,372 31 0 0 0 102 178 39 109 113 97 591 1,260	0 0 0 0 0 0 0 0 0 0 0 0 0 0 0 0 0 0 0 0	0 0 0 1 1 0 0 0 0 0 1 0 0 0 0 0 0 0 0 0	399 176 147 324 199 248 51 147 225 1,044 64 270 0 421 714 4,370 31 0 0 102 178 39 109 113 97 591	0 0 0 0 0 0 0 0 0 0 0 0 17 12 2 2 61		0 0 0 0 0 0 0 0 0 0 0 0 0 0 0 0 0 0 0 0	0 0 0 0 0 0 0 0 0 0 0 0 17 12 2 51	0 0 0 0 0 0 0 0 0 0 0 0 0 0 0 0 0 0 0	000000000000000000000000000000000000000	0 0 0 0 0 0 0 0 0 0 0 0 0 0 0 0 0 0 0	0 0 0 0 0 0 0 0 0 0 0 0 0 0 0 0 0 0 0	399 176 147 325 19 248 51 177 225 1,045 64 270 17 433 716 4,433	0 0 0 0 0 0 0 0 0 0 0 0 0 0 0 0 0 0 0 0	0 0 0 0 0 0 0 0 0 0 0 0 0 0 0 0 0 0 0 0	11,000
Kapolei Kaufuokahai Kaupea Kaupuni Kewalo Kumuhau Lualualei Malu'ohai Nanakuli Papakolea Princess Kahanu Estates Walahaole Walamanalo TOTAL MAUI Hikina Kahikhul Keokea Leialii Paukukalo Walehu 2 Walehu 3 Walehu 4 Walehu 4 Walohuli TOTAL EAST HAWAII Discovery Harbour Camaoa Caumana Cauwana Cauwana Cauwana Cimitersity Heights Valakea TOTAL VEST HAWAII Onokaia LUTEST HAWAII	176 147 325 199 248 51 147 225 1.045 4 270 0 421 714 4,372 31 0 0 102 178 39 109 113 97 591 1,260	0 0 0 0 0 0 0 0 0 0 0 0 0 0 0 0 0 0 0 0	0 0 1 0 0 0 0 0 0 0 0 0 0 0 0 0 0 0 0 0	176 147 324 19 248 51 147 225 1,044 270 0 421 714 4,370 31 0 0 102 178 39 109 113 97 591	0 0 0 0 0 0 0 0 0 0 0 0 0 0 0 0 0 0 0	0 0 0 0 0 0 0 0 0 0 0 0 0 0 0 0 0 0 0 0	000000000000000000000000000000000000000	0 0 0 0 0 0 30 0 0 0 0 17 12 2 51	0 0 0 0 0 0 0 0 0 0 0 0 0 0 0 0 0 0 0	0 0 0 0 0 0 0 0 0 0 0 0 0 0 0 0 0 0 0 0	0 0 0 0 0 0 0 0 0 0 0 0 0 0 0 0 0 0 0 0	0 0 0 0 0 0 0 0 0 0 0 0 0 0 0 0 0 0 0	176 147 325 19 248 51 177 225 1,045 64 270 17 433 716 4,433 31 75 64 102 178 39	0 0 0 0 0 0 0 0 0 0 0 0 0 0 0 0 0 0 0 0	0 0 0 1 1 0 0 0 0 0 0 0 0 0 0 0 0 0 0 0	1 1 3 3 2 1 1 2 2 1,00 2 2 4 4 4,4 4 4 4 4 4 4 4 4 4 4 4 4 4 4
Kaufuokahai Kaupea Kaupuni Kaupea Kaupuni Kewalo Kumuhau Lualuralel Malu'ohai Nanakuli Papakolea Princess Kahanu Estates Waiahole Walanae Walmanato TOTAL MAUI Hikina Kahikinui Keokea Leialii Paukukalo Waiehu 1 Waiehu 2 Walehu 3 Walehu 4 Waiohuli TOTAL EAST HAWAII Discovery Harbour (amaoa (aumana (aumana (aumana (auristown Aakuu anaewa riiihonua turueo Iniversity Heights Vaiakea TOTAL VEST HAWAII Ionokaia Iumuula	147 325 19 248 51 147 225 1,045 64 270 0 421 714 4,372 31 0 0 0 102 178 39 109 113 97 591 1,260	0 0 0 0 0 0 0 0 0 0 0 0 0 0 0 0 0 0 0 0	0 1 0 0 0 0 0 0 0 0 0 0 0 0 0 0 0 0 0 0	147 324 19 248 51 147 225 1,044 64 270 0 421 714 4,370 31 0 0 102 178 39 109 109 113 97 591	0 0 0 0 0 0 0 0 0 0 0 0 0 0 0 0 0 0 0	0 0 0 0 0 0 0 0 0 0 0 0 0 0 0 0 0 0 0 0	000000000000000000000000000000000000000	0 0 0 0 0 30 0 0 0 17 12 2 51	0 0 0 0 0 0 0 0 0 0 0 0 0 0 0 0 0 0 0	0 0 0 0 0 0 0 0 0 0 0 0 0 0 0 0 0 0 0 0	0 0 0 0 0 0 0 0 0 0 0 0 0 0 0 0 0 0 0 0	0 0 0 0 0 0 0 0 0 0 0 0 0 0 0 0 0 0 0	147 325 19 248 51 177 225 1,045 64 270 17 433 716 4,433 31 75 64 102 178 39	0 0 0 0 0 0 0 0 0 0 0 0 0 0 0 0 0 0 0 0	0 1 0 0 0 0 0 0 0 0 0 0 0 0 0 0 0 0 0 0	1 3 2 1,0 2 4,4 7,4,4 10 10 11 11 11 11 11
Kaupea Kaupuni Kewalo Kewalo Kumuhau Lualualel Malu'ohai Nanakuli Papakolea Princess Kahanu Estates Waiahofe Walanae Walmanalo TOTAL MAUI Hikina Kahikhul Keokea Leialii Paukukalo Waiehu 1 Waiehu 1 Waiehu 2 Waiehu 3 Waiehu 4 Waiohuli TOTAL EAST HAWAII Discovery Harbour Kamaoa Kaumana Keaukaha Kurtistown Makuu Panaewa Pilihonua Purueo Iniversity Heights Vaiakea TOTAL VEST HAWAII Onokaia JUMUNIA	325 19 248 51 147 225 1,045 64 270 0 421 714 4,372 31 0 0 0 102 178 39 109 113 97 591 1,260	0 0 0 0 0 0 0 0 0 0 0 0 0 0 0 0 0 0 0 0	1 0 0 0 0 0 0 0 0 0 0 0 0 0 0 0 0 0 0 0	324 19 248 51 147 225 1,044 64 270 0 421 714 4,370 31 0 0 102 178 39 109 103 113 97 591	0 0 0 30 0 0 0 0 177 12 2 61	0 0 0 0 0 0 0 0 0 0 0 0 0 0 0 0 0 0 0 0	0 0 0 0 0 0 0 0 0 0 0 0 0 0 0 0 0 0 0 0	0 0 0 0 30 0 0 0 17 12 2 51	0 0 0 0 0 0 0 0 0 0 0 0 0 0 0 0 0 0 0	0 0 0 0 0 0 0 0 0 0 0 0 0 0 0 0 0 0 0 0	0 0 0 0 0 0 0 0 0 0 0 0 0 0 0 0 0 0 0 0	0 0 0 0 0 0 0 0 0 0 0 0 0 0 0 0 0 0 0	325 19 248 51 177 225 1,045 64 270 17 433 716 4,433 31 75 64 102 178 39	0 0 0 0 0 0 0 0 0 0 0 0 0 0 0 0 0 0 0 0	1 0 0 0 0 0 0 0 0 0 0 0 0 0 0 0 0 0 0 0	1 3 2 1,0 2 4,4 7,4,4 10 10 11 11 11 11 11
Kaupuni Kawalo Kumuhau Lualualel Malu'ohai Nanakuli Papakolea Princess Kahanu Estates Waiahole Kahikhuli Keokea Leialii Paukukalo Waiehu 1 Waiehu 1 Waiehu 2 Waiehu 3 Waiehu 4 Waiohuli TOTAL EAST HAWAII Oiscovery Harbour kamaoa kaumana keaukaha kurtistown Makuu Vanaewa Viihonua Vuueo Iniversity Heights Vaiakea TOTAL	19 248 51 147 225 1,045 64 270 0 421 714 4,372 31 0 0 102 178 39 109 113 97 591 1,260	0 0 0 0 0 0 0 0 0 0 0 0 0 0 0 0 0 0 0 0	0 0 0 0 0 1 1 0 0 0 0 0 0 0 0 0 0 0 0 0	19 248 51 147 225 1,044 64 270 0 421 714 4,370 31 0 0 102 178 39 109 113 97 591	0 0 0 0 0 0 0 0 177 122 2 61	0 0 0 0 0 0 0 0 0 0 0 0 0 0 0 0 0 0 0 0	0 0 0 0 0 0 0 0 0 0 0 0 0 0 0 0 0 0 0 0	0 0 0 30 0 0 0 17 12 2 51	0 0 0 0 0 0 0 0 0 0 0 0 0 0	0 0 0 0 0 0 0 0 0 0 0 0 0 0 0 0 0 0 0 0	0 0 0 0 0 0 0 0 0 0 0 0 0 0 0 0 0 0 0 0	0 0 0 0 0 0 0 0 0 0 0 0 0 0	19 248 51 177 225 1,045 64 270 177 433 716 4,433 31 75 64 102 178 39	0 0 0 0 0 0 0 0 0 0 0 0 0 0 0 0 0 0 0 0	0 0 0 0 0 1 0 0 0 0 0 0 0	3 2 1,0 1,0 2 4,7 4,4
Kewalo Kumuhau Lualuralel Malu'ohai Nanakuli Papakolea Princess Kahanu Estates Waiahole Waiahole Waiamanalo TOTAL MAUI Hikina Kahikhui Keokea Leialii Paukukalo Waiehu 2 Waiehu 3 Walehu 4 Waiohuli TOTAL EAST HAWAII Discovery Harbour Camaoa (aumana Keaukaha Kurtistown Alakuu Panaewa Pilhonua Puueo Iniversity Helghts Vaiakea TOTAL	248 51 147 225 1,045 64 270 0 421 714 4,372 31 0 0 102 178 39 109 113 97 591 1,260	0 0 0 0 0 0 0 0 0 0 0 0 0 0 0 0 0 0 0 0	0 0 0 1 1 0 0 0 0 0 0 0 0 0 0 0 0 0 0 0	248 51 147 225 1,044 64 270 0 421 714 4,370 31 0 0 102 178 39 109 113 97 591	0 0 0 0 0 0 17 12 2 61	0 0 0 0 0 0 0 0 0 0 0 0 0 0 0 0 0 0 0 0	0 0 0 0 0 0 0 0 0 0 0 0 0 0 0 0 0 0 0 0	0 0 30 0 0 0 0 17 12 2 51	0 0 0 0 0 0 0 0 0 0 0 0 0 0 0 0 0 0 0	0 0 0 0 0 0 0 0 0 0 0 0 0 0 0 0 0 0 0 0	0 0 0 0 0 0 0 0 0 0 0 0 0 0 0 0 0 0 0 0	0 0 0 0 0 0 0 0 0 0	19 248 51 177 225 1,045 64 270 177 433 716 4,433 31 75 64 102 178 39	0 0 0 0 0 0 0 0 0 0 0 0 0 0 0 0 0 0 0 0	0 0 0 1 0 0 0 0 0 2	2 1,0 1,0 4: 4: 7,7 4,4:
Kumuhau Lualualel Malu'ohai Nanakuli Papakolea Princess Kahanu Estates Waiahole Walanae Walmanalo TOTAL MAUI Hikina Kahikinui Keokea Leialii Paukukalo Walehu 1 Walehu 2 Walehu 3 Walehu 4 Walehu 4 Waiohuli TOTAL EAST HAWAII Discovery Harbour Kamaoa (aumana (aum	51 147 225 1.045 64 270 0 421 714 4,372 31 0 0 0 102 178 39 109 113 97 591 1,260	0 0 0 0 0 0 0 0 0 0 0 0 0 0 0 0 0 0 0 0	0 0 0 1 1 0 0 0 0 0 0 0 0 0 0 0 0 0 0 0	51 147 225 1,044 64 270 0 421 714 4,370 31 0 0 102 178 39 109 113 97 591	0 30 0 0 0 17 12 2 61 0 0 0 64 0 0	0 0 0 0 0 0 0 0 0 0 0 0 0 0 0 0 0 0 0 0	0 0 0 0 0 0 0 0 0 0 0 0 0 0 0 0 0 0 0 0	0 30 0 0 0 0 17 12 2 51	0 0 0 0 0 0 0 0 0 0 0 0 0 0 0 0 0 0 0	0 0 0 0 0 0 0 0 0 0 0 0 0 0 0 0 0 0 0 0	0 0 0 0 0 0 0 0 0 0 0 0 0 0 0 0 0 0 0 0	0 0 0 0 0 0 0 0 0 0	248 51 177 225 1,045 64 270 17 433 716 4,433 31 75 64 102 178 39	0 0 0 0 0 0 0 0 0 0 0 0 0 0 0 0 0 0 0 0	0 0 0 1 0 0 0 0 0 2	2 1,0 2 1,0 4,4 7,7 4,4 6 10 10 11
Lualuslel Malu'ohai Nanakuii Papakolea Princess Kahanu Estates Waiahole Walanae Walmanato TOTAL MAUI Hikina Kahikinui Keokea Leialii Paukukalo Waiehu 1 Waiehu 2 Walehu 3 Walehu 4 Waiohuli TOTAL EAST HAWAII Discovery Harbour Kamaoa Kaumana Kaumana Keaukaha Kurtistown Jakuu Janaewa Jiihonua Juueo Jiriversity Heights Vaiakea TOTAL VEST HAWAII Ionokaia Iumuula	147 225 1,045 64 2700 0 421 714 4,372 31 0 0 0 102 178 39 109 113 97 591 1,260	0 0 0 0 0 0 0 0 0 0 0 0 0 0 0 0 0 0 0 0	0 0 1 0 0 0 0 0 0 0 0 0 0 0 0 0 0 0 0 0	147 225 1,044 64 270 0 421 714 4,370 31 0 0 102 178 39 109 109 113 97 591	30 0 0 0 177 12 2 61 0 0 64 0 0 0 0 0	0 0 0 0 0 0 0 0 0 0 0 0 0 0 0 0 0 0 0 0	0 0 0 0 0 0 0 0 0 0 0 0 0 0 0 0 0 0 0 0	0 30 0 0 0 0 17 12 2 51	0 0 0 0 0 0 0 0 0 0 0	0 0 0 0 0 0 0 0 0 0 0 0 0 0 0 0 0 0 0 0	0 0 0 0 0 0 0 0 0	0 0 0 0 0 0 0 0 0 0	51 177 225 1,045 64 270 17 433 716 4,433 31 75 64 102 178 39	0 0 0 0 0 0 0 0 0 0 0 0 0 0 0 0 0 0 0 0	0 0 0 1 0 0 0 0 2 0 0 0 0 0 0	11 22 1,00 4 4 77 4,44 5 6 10 10 10 10 10 10 10 10 10 10 10 10 10
Malu'ohai Nanakuli Papakolea Princess Kahanu Estates Waiahole Waiahole Waiahole Waiahole Waiahole Walmanalo TOTAL MAUI Hikina Kahikinui Keokea Leialii Paukukalo Waiehu 1 Waiehu 1 Waiehu 2 Waiehu 3 Waiehu 4 Waiohuli TOTAL EAST HAWAII Oiscovery Harbour kamaoa Kurtistown Aakuu Panaewa Piihonua Purueo Jiriversity Heights Vaiakea TOTAL VEST HAWAII Ionokaia Iumuula	225 1,045 64 270 0 421 714 4,372 31 0 0 0 102 178 39 109 113 97 591 1,260	0 0 0 0 0 0 0 0 0 0 0 0 0 0 0 0 0 0 0	0 1 0 0 0 0 0 0 0 0 0 0 0 0 0 0 0 0 0 0	147 225 1,044 64 270 0 421 714 4,370 31 0 0 102 178 39 109 109 113 97 591	30 0 0 0 177 12 2 61 0 0 64 0 0 0 0 0	0 0 0 0 0 0 0 0 0 0 0 0 0 0 0 0 0 0 0 0	0 0 0 0 0 0 0 0 0 0 0 0 0 0 0 0 0 0 0 0	30 0 0 0 0 17 12 2 51	0 0 0 0 0 0 0 0 0 0 75 0 0	0 0 0 0 0 0 0 0 0 0 0	0 0 0 0 0 0 0 0	0 0 0 0 0 0 0 0 0	177 225 1,045 64 270 17 433 716 4,433 31 75 64 102 178 39	0 0 0 0 0 0 0 0 0 0 0 0 0 0 0 0 0 0 0 0	0 0 1 0 0 0 0 0 2	1 2 1,0 4 4 4 4 4 4 4 4 4 4 4 4 4 4 4 4 4 4 4
Nanakuli Papakolea Princess Kahanu Estates Waiahole Waiahole Waiahole Waianae Walmanalo TOTAL MAUI Hikina Keokea Leialii Paukukalo Waiehu 1 Waiehu 2 Waiehu 3 Walehu 4 Waiehu 4 Waiohuli TOTAL EAST HAWAII Oliscovery Harbour Kamaoa Kaumana Keaukaha Kurtistown Makuu Panaewa Piihonua Puueo Jiniversity Helights Vaiakea TOTAL	225 1,045 64 270 0 421 714 4,372 31 0 0 0 102 178 39 109 113 97 591 1,260	0 0 0 0 0 0 0 0 0 0 0 0 0 0 0 0 0 0 0	0 1 0 0 0 0 0 0 0 0 0 0 0 0 0 0 0 0 0 0	225 1,044 64 270 0 421 714 4,370 31 0 0 102 178 39 109 113 97 591	0 0 0 177 12 2 61 0 0 0 0 0 0 0 0	0 0 0 0 0 0 0 0 0 0 0 0 0 0 0 0 0 0 0 0	0 0 0 0 0 0 0 0 0 0 0 0 0 0 0 0 0 0 0 0	0 0 0 0 17 12 2 51	0 0 0 0 0 0 0 0 0	0 0 0 0 0 0 0 0 0 0 0	0 0 0 0 0 0 0 0	0 0 0 0 0 0 0 0 0 0 0 0 0 0 0 0 0 0 0	225 1,045 64 270 17 433 716 4,433 31 75 64 102 178 39	0 0 0 0 0 0 0 0 0 0 0 0 0 0 0 0 0 0 0 0	0 1 0 0 0 0 0 2 0 0 0 0 0	2 1,0 4 4 7 7 4,44 5 1 1 1 1 1 1 1 1 1 1 1 1 1 1 1 1 1 1
Nanakuli Papakolea Princess Kahanu Estates Waiahofe Waiahofe Waianaa Walmanalo TOTAL MAUI Hikina Kahikinui Keekea Leialii Paukukalo Waiehu 1 Waiehu 2 Waiehu 3 Waiehu 4 Waiehu 4 Waiohuli TOTAL EAST HAWAII Discovery Harbour Kamaoa Kaumana Keaukaha Kurtistown Makuu Panaewa Piihonua Purueo Jiriversity Heights Waiekea TOTAL VEST HAWAII Ionokaia Idunuula	1,045 64 270 0 421 714 4,372 31 0 0 102 178 39 109 113 97 591 1,260	0 0 0 0 0 0 0 0 0 0 0 0 0 0 0 0 0 0 0	1 0 0 0 0 0 0 0 0 0 0 0 0 0 0 0 0 0 0 0	1,044 64 270 0 421 714 4,370 31 0 0 102 178 39 109 113 97 591	0 0 177 122 2 61 0 0 64 0 0 0 0	0 0 0 0 0 0 0 0 0 0 0 0 0 0 0 0 0 0 0 0	0 0 0 0 0 0 0 0 0 0 0 0 0 0 0 0 0 0 0 0	0 0 0 17 12 2 51	0 0 0 0 0 0 0 0	0 0 0 0 0 0 0 0 0	0 0 0 0 0 0 0	0 0 0 0 0 0 0 75 0	1,045 64 270 17 433 716 4,433 31 75 64 102 178 39	0 0 0 0 0 0 0 0 0 0	0 0 0 2 0 0 0 0 0	1,04 6 27 1 43 71 4,43 3 7 6 10 17 3
Papakolea Princess Kahanu Estates Waiahole Walanae Walmanalo TOTAL MAUI Hikina Kahikhui Keokea Leialii Paukukalo Walehu 2 Walehu 3 Walehu 3 Walehu 4 Walehu 5 Walehu 5 Walehu 6 Walehu 7 Walehu 8 Walehu 8 Walehu 9 Walehu 9 Walehu 9 Walehu 1 TOTAL EAST HAWAII Discovery Harbour Kamaoa Kaumana Keaukaha Kurtistown Malakuu Panaewa Pilhonua Purueo Jiniversity Heights Walekea TOTAL	64 270 0 421 714 4,372 31 0 0 102 178 39 109 113 97 1,260	0 0 0 0 0 0 0 0 0 0 0 0 0 0 0 0 0 0 0	0 0 0 0 0 0 0 0 0 0 0 0 0 0 0 0 0 0 0 0	64 270 0 421 714 4,370 31 0 0 102 178 39 109 103 97 591	0 0 17 12 2 61 0 0 0 64 0 0 0 0	0 0 0 0 0 0 0 0 0 0 0 0	0 0 0 0 0 0 0 0 0 0 0 0 0 0 0 0 0 0 0 0	0 0 17 12 2 51 0 0 64 0 0	0 0 0 0 0 0 75 0 0	0 0 0 0 0 0 0 0 0	0 0 0 0 0 0	0 0 0 0 0 0 75 0	64 270 17 433 716 4,433 31 75 64 102 178 39	0 0 0 0 0 0	0 0 0 0 2 0 0 0 0 0	27 1 43 71 4,43 3 7 6 10 17 3
Princess Kahanu Estates Waiahole Walanae Walanae Walmanalo TOTAL MAUI Hikina Kahikinul Keokea Leialii Paukukalo Waiehu 1 Walehu 2 Walehu 3 Walehu 4 Waiohuli TOTAL EAST HAWAII Discovery Harbour Kamaoa Kaumana Keaukaha Kurtistown Aakuu Panaewa Piihonua Puueo University Heights Vaiakea TOTAL VEST HAWAII Ionokaia	270 0 421 714 4,372 31 0 0 0 102 178 39 109 113 97 591 1,260	0 0 0 0 0 0 0 0 0 0 0 0 0 0 0 0 0 0 0	0 0 0 0 2 0 0 0 0 0 0 0	270 0 421 714 4,370 31 0 0 102 178 39 109 113 97 591	0 17 12 2 61 0 0 64 0 0 0 0 0	0 0 0 0 0 0 0 0 0	0 0 0 0 0 0 0 0 0 0 0 0 0 0 0 0 0 0 0 0	0 17 12 2 51 0 0 0 64 0 0	0 0 0 0 75 0 0	0 0 0 0 0 0 0	0 0 0 0 0	0 0 0 0 0 75 0 0	270 17 433 716 4,433 31 75 64 102 178 39	0 0 0 0 0 0 0 0	0 0 0 2 0 0 0 0 0	22 44 71 4,43 3 7 6 10 17 3
Waiahole Walanae Walmanalo TOTAL MAUI Hikina Kahikinui Keokea Leialii Paukukalo Waiehu 1 Waiehu 2 Waiehu 3 Waiehu 4 Waiohuli TOTAL EAST HAWAII Discovery Harbour Kamaoa Kaumana Keaukaha Kurtistown Makuu Panaewa Piihonua Purueo Jniversity Heights Waiekea TOTAL VEST HAWAII Ionokaia	0 421 714 4,372 31 0 0 0 102 178 39 109 113 97 591 1,260	0 0 0 0 0 0 0 0 0 0 0 0 0	0 0 0 2 0 0 0 0 0 0 0 0 0 0 0 0 0 0 0 0	0 421 714 4,370 31 0 0 102 178 39 109 113 97 591	17 12 2 2 61 0 0 0 0 0 0 0 0 0 0 0 0 0 0 0 0 0 0	0 0 0 0 0 0 0 0 0 0	0 0 0 0 0 0 0 0 0 0 0 0 0 0 0 0 0 0 0 0	17 12 2 51 0 0 64 0 0	0 0 0 75 0 0	0 0 0 0	0 0 0 0	0 0 0 0 75 0 0	17 433 716 4,433 31 75 64 102 178 39	0 0 0 0 0 0 0 0	0 0 2 0 0 0 0 0	44.45 77 4,44 10 10 17 3
Walanae Walmanalo TOTAL MAUI HAILI	421 774 4,372 31 0 0 0 102 178 39 109 113 97 591 1,260	0 0 0 0 0 0 0 0 0 0 0 0	0 0 2 0 0 0 0 0 0 0 0 0 0 0	421 714 4,370 31 0 0 102 178 39 109 113 97 591	12 2 61 0 0 0 0 0 0 0 0 0 0 0 0 0 0 0 0 0 0	0 0 0 0 0 0 0 0 0 0	0 0 0 0 0 0 0 0 0 0 0 0 0 0 0 0 0 0 0 0	12 2 51 0 0 64 0 0	0 0 75 0 0	0 0 0 0 0	0 0 0	0 0 0 75 0 0	433 716 4,433 31 75 64 102 178 39	0 0 0 0 0 0 0	0 0 2 0 0 0 0 0	4,43
Walmanato TOTAL MAUI Hikina Kahikinui Keokea Leialii Paukukalo Walehu 2 Walehu 2 Walehu 3 Walehu 4 Walehu 5 Walehu 6 Walehu 7 Walehu 7 Walehu 8 Walehu 8 Walehu 9 Walehu 9 Walehu 1 TOTAL EAST HAWAII Discovery Harbour Kamaoa Kumanaa Keaukaha Kurtistown Makuu Panaewa Pilhonua Purueo Diriversity Heights Walekea TOTAL	714 4,372 31 0 0 102 178 39 109 113 97 591 1,260	0 0 0 0 0 0 0 0 0 0 0 0	0 2 0 0 0 0 0 0 0 0 0 0 0	714 4,370 31 0 0 102 178 39 109 113 97 591	0 0 0 64 0 0 0 0 0	0 0 0 0 0 0 0 0 0	0 0 0 0 0 0 0 0 0 0 0 0 0 0 0 0 0 0 0 0	0 0 0 64 0 0	0 0 75 0 0 0	0 0 0 0 0	0 0 0 0 0 0	0 0 75 0 0	716 4,433 31 75 64 102 178 39	0 0 0 0 0	0 2 0 0 0 0 0 0	4; 7:1 4,43 3 6 10 17 3
MAUI Hikina Kahikinui Keokea Leialii Paukukalo Walehu 1 Walehu 2 Walehu 3 Walehu 4 Walohuli TOTAL EAST HAWAII Discovery Harbour Kamaoa Kaumana Keaukaha Kuritstown Makuu Panaewa Pilhonua Puueo Jniversity Heights Vaiakea TOTAL	4,372 31 0 0 102 178 39 109 113 97 591 1,260	0 0 0 0 0 0 0 0 0	0 0 0 0 0 0 0 0 0 0	4,370 31 0 0 102 178 39 109 113 97 591	0 0 0 64 0 0 0 0	0 0 0 0 0 0 0	0 0 0 0 0 0 0 0 0 0 0 0 0 0 0 0 0 0 0 0	61 0 0 64 0 0	0 75 0 0 0	0 0 0 0 0	0 0 0 0 0 0	0 0 75 0 0	716 4,433 31 75 64 102 178 39	0 0 0 0 0	0 2 0 0 0 0 0 0	7: 4,4:
MAUI Hikina Kahikinui Keokea Leialii Paukukalo Waiehu 1 Walehu 2 Walehu 3 Walehu 4 Waiohuli TOTAL EAST HAWAII Discovery Harbour Kamaoa Kaumana Keaukaha Kuristown Aakuu Panaewa Piihonua Puueo Jiriversity Heights Vaiakea TOTAL VEST HAWAII Ionokaia	31 0 0 102 178 39 109 113 97 591 1,260	0 0 0 0 0 0 0 0 0	0 0 0 0 0 0 0 0	31 0 0 102 178 39 109 113 97	0 0 0 64 0 0 0 0	0 0 0 0 0 0	0 0 0 0 0 0 0 0 0 0 0 0 0 0 0 0 0 0 0 0	61 0 0 64 0 0	0 75 0 0 0	0 0 0 0 0 0	0 0 0 0 0	0 75 0 0	4,433 31 75 64 102 178 39	0 0 0 0 0 0	0 0 0 0 0 0	4,45
Hikina Kahikinui Keokea Leialii Paukukalo Walehu 1 Walehu 2 Walehu 3 Walehu 4 Walohuli TOTAL EAST HAWAII Discovery Harbour Kamaoa Kaumana Keaukaha Kuritstown Makuu Panaewa Pilhonua Puueo University Heights Vaiakea TOTAL	0 0 102 178 39 109 113 97 591 1,260	0 0 0 0 0 0 0 0	0 0 0 0 0 0	31 0 0 102 178 39 109 113 97	0 0 64 0 0 0 0	0 0 0 0	0 0 0 0 0 0 0 0 0	0 0 64 0 0	0 75 0 0	0 0 0 0 0	0 0 0 0	0 75 0 0	31 75 64 102 178 39	0 0 0 0	0 0 0 0 0	3 7 6 10 17 3
Hikina Kahikinui Keokea Leialii Paukukalo Walehu 1 Walehu 2 Walehu 3 Walehu 4 Walohuli TOTAL EAST HAWAII Discovery Harbour Kamaoa Kaumana Keaukaha Kuritstown Makuu Panaewa Pilhonua Puueo University Heights Vaiakea TOTAL	0 0 102 178 39 109 113 97 591 1,260	0 0 0 0 0 0 0 0	0 0 0 0 0 0	0 0 102 178 39 109 113 97	0 64 0 0 0 0 0	0 0 0 0	0 0 0 0 0	0 64 0 0	75 0 0 0 0	0 0 0	0 0 0	75 0 0 0	75 64 102 178 39	0 0 0 0	0 0 0 0 0	7 6 10 17 3 10
Kahikinui Keokea Leialii Paukukalo Waiehu 1 Waiehu 2 Walehu 3 Walehu 4 Waiohuli TOTAL EAST HAWAII Discovery Harbour Kamaoa Kaumana Keaukaha Kurtistown Aakuu Panaewa Piihonua Puueo University Heights Vaiakea TOTAL VEST HAWAII Ionokaia	0 0 102 178 39 109 113 97 591 1,260	0 0 0 0 0 0 0 0	0 0 0 0 0 0	0 0 102 178 39 109 113 97	0 64 0 0 0 0 0 0	0 0 0 0	0 0 0 0 0	0 64 0 0	75 0 0 0 0	0 0 0	0 0 0	75 0 0 0	75 64 102 178 39	0 0 0 0	0 0 0 0 0	7 6 10 17 3 10
Keokea Leialii Paukukalo Waiehu 1 Waiehu 2 Waiehu 3 Walehu 4 Waiohuli TOTAL EAST HAWAII Discovery Harbour Kamaoa Kaumana Keaukaha Kurtistown Makuu Panaewa Piihonua Purueo Jniversity Heights Waiekea TOTAL VEST HAWAII Ionokaia	0 102 178 39 109 113 97 591 1,260	0 0 0 0 0 0 0	0 0 0 0 0 0	0 102 178 39 109 113 97	64 0 0 0 0 0 0	0 0 0 0	0 0 0 0	64 0 0 0	75 0 0 0 0	0 0 0	0 0 0	75 0 0 0	75 64 102 178 39	0 0 0 0	0 0 0 0 0	7 6 10 17 3 10
Leialii Paukukalo Walehu 1 Walehu 2 Walehu 3 Walehu 4 Waiohuli TOTAL EAST HAWAII Discovery Harbour Kamaoa Keaukaha Kurtistown Makuu Panaewa Piihonua Purueo Jniversity Heights Waiakea TOTAL VEST HAWAII	102 178 39 109 113 97 591 1,260	0 0 0 0 0 0 0	0 0 0 0 0	102 178 39 109 113 97 591	64 0 0 0 0 0 0	0 0 0 0	0 0 0 0	64 0 0 0	0 0 0	0 0 0	0 0 0	0	64 102 178 39	0 0 0	0 0 0 0	6 10 17 3 10
Paukukalo Waiehu 1 Waiehu 2 Waiehu 3 Waiehu 4 Waiehu 4 Waiehu 4 Waiohuli TOTAL EAST HAWAII Discovery Harbour Kamaoa Kaumana Keaukaha Kurtistown Makuu Panaewa Pithonua Purueo Juriversity Heights Vaiakea TOTAL WEST HAWAII Ionokaia	178 39 109 113 97 591 1,260	0 0 0 0 0 0 0	0 0 0 0 0	102 178 39 109 113 97 591	0 0 0 0 0	0 0 0	0 0 0 0	0 0 0	0 0 0	0	0	0	102 178 39	0	0 0 0	10 17 3 10
Paukukalo Waiehu 1 Waiehu 2 Waiehu 3 Waiehu 4 Waiehu 4 Waiehu 4 Waiohuli TOTAL EAST HAWAII Discovery Harbour Kamaoa Kaumana Keaukaha Kurtistown Makuu Panaewa Pithonua Purueo Juriversity Heights Vaiakea TOTAL WEST HAWAII Ionokaia	178 39 109 113 97 591 1,260	0 0 0 0 0 0	0 0 0 0 0 0	178 39 109 113 97 591	0 0 0 0 0	0 0 0	0 0 0	0	0	0	0	0	178 39	0	0	17 3 10
Walehu 1 Walehu 2 Walehu 3 Walehu 4 Walehu 6 EAST HAWAII Discovery Harbour Kamaoa Kaumana Keaukaha Kuritstown Makuu Panaewa Pilhonua Puueo University Heights Valakea TOTAL VEST HAWAII Ionokalia	39 109 113 97 591 1,260	0 0 0 0 0 0	0 0 0 0 0	39 109 113 97 591	0 0 0 0	0	0	ŏ	0				39	0	0	3 10
Walehu 2 Walehu 3 Walehu 4 Waiohuli TOTAL EAST HAWAII Discovery Harbour Kamaoa Kaumana Keaukaha Kuritistown Aakuu Panaewa Piihonua Puueo University Heights Vaiakea TOTAL VEST HAWAII Ionokaia	109 113 97 591 1,260	0 0 0 0 0	0 0 0 0	109 113 97 591	0 0 0 0	0	0	-	-	O	n	0			0	10
Walehu 3 Walehu 4 Walohuli TOTAL EAST HAWAII Discovery Harbour Kamaoa Kaumana Keaukaha Kurtistown Makuu Panaewa Piihonua Pureo Jniversity Heights Waiakea TOTAL VEST HAWAII Ionokaia	113 97 591 1,260	0 0 0 0	0 0 0	113 97 591	0 0 0	0	0	0			-			0	-	
Walehu 4 Waiohuli TOTAL EAST HAWAII Discovery Harbour Kamaoa Kamaoa Kamana Keaukaha Kurtistown Makuu Panaewa Pilhonua Pureo Iniversity Heights Waiakea TOTAL VEST HAWAII Ionokaia	97 591 1,260 2 0 43	0 0 0	0 0 0	97 591	0	-			0	0	0	0	109	•	n	
Waiohuli TOTAL EAST HAWAII Discovery Harbour Kamaoa Kaumana Keaukaha Kurtistown Makuu Panaewa Pilihonua Purueo Jiversity Heights Vaiakea TOTAL VEST HAWAII Ionokaia	591 1,260 2 0 43	0 0 0	0	591	0	0	•	0	0	0	0	0	113	0	U	11
TOTAL EAST HAWAII Discovery Harbour Kamaoa Kaumana Keaukaha Kuritistown Makuu Panaewa Pilihonua Puneo Jniversity Heights Vaiakea TOTAL VEST HAWAII Ionokaia	1,260 2 0 43	0 0 0	0				0	0	0	0	0	0	97	0	Ō	9
EAST HAWAII Discovery Harbour Kamaoa Kaumana Keaukaha Kuritistown Aakuu Panaewa Piihonua Puueo University Heights Vaiakea TOTAL VEST HAWAII Ionokaia	2 0 43	0	-	1,260	64	0	0	0	Ó	ō	Ď	Ŏ	591	ō	Õ	59
Discovery Harbour Kamaoa Kaumana Keaukaha Kurtistown Makuu Panaewa Pithonua Purueo Jiversity Heights Vaiakea TOTAL VEST HAWAII Ionokaia	0 43	0	n			0	0	64	75	Ö	Ō	75	1,399	Õ	Õ	1,39
Discovery Harbour Kamaoa Kaumana Keaukaha Kurtistown Makuu Panaewa Pithonua Purueo Jiversity Heights Vaiakea TOTAL VEST HAWAII Ionokaia	0 43	0	n										1,000	<u> </u>		1,33
Kamaoa Kaumana Keaukaha Kuritistown Makuu Panaewa Pilhonua Puueo Jniversity Heights Vaiakea TOTAL VEST HAWAII Ionokaia	0 43	0	Ω													
Kaumana Keaukaha Kurtistown Makuu Panaewa Piihonua Purueo Jniversity Heights Waiakea TOTAL VEST HAWAII Ionokaia	43			2	0	0	0	0	0	0	0	0	2	0	0	
Keaukaha Kurtistown Makuu Panaewa Pilhonua Pureo Iniversity Heights Valakea TOTAL VEST HAWAII Ionokaia			0	0	0	0	0	0	25	ō	Ď	25	25	Ö	ŏ	2
Kurtistown Makuu Panaewa Pilihonua Purueo Dhiversity Helghts Valakea TOTAL VEST HAWAII Ionokala	471	0	0	43	0	Ó	Ō	ō	0	Ď	0	0	43	0	0	
Makuu Panaewa Pilhonua Puueo Jniversity Helghts Valakea TOTAL VEST HAWAII Ionokala		0	0	471	ō	ō	Ŏ	ŏ	Ď	Ö	Ô	0		-		43
Makuu Panaewa Pilhonua Puueo Jniversity Helghts Valakea TOTAL VEST HAWAII Ionokala	3	Õ	Ö	3	0	Ö	0	0	0			-	471	0	0	471
Panaewa Pilhonua Puneo Jilyersity Heights Vaiakea TOTAL VEST HAWAII Ionokaia	ő	Ö	Ŏ	0	120	0	0			0	0	0	3	0	0	3
Pilhonua Purueo Jniversity Heights Waiakea TOTAL WEST HAWAII Ionokaia	13	0	0			_		120	0	0	0	0.	120	0	0	120
Prueo University Heights Vaiakea TOTAL VEST HAWAII Honokaia	17	0	0	13	260	0	0	260	0	0	0	0	273	0	0	273
Jniversity Heights Vaiakea TOTAL VEST HAWAII Ionokaia Iumuula		-		17	0	0	0	0	0	0	0	0	17	0	0	17
Vaiakea TOTAL VEST HAWAII Ionokaia Iumuula	0	0	0	0	12	0	0	12	0	0	0	0	12	0	0	12
TOTAL VEST HAWAII Ionokaia	4	0	0	4	. 0	0	0	. 0	0	0	D	0	4	0	Ō	4
VEST HAWAII Ionokaia Iumuula	285	0	0	285	0	0	0	0	0	0	0	0	285	ō	Ö	285
lonokaia Iumuula	838	0	0	838	392	0	0	392	25	ō	Ŏ	25	1,255	Ö	0	1,255
lonokaia Iumuula																
lumuula				_		_	_									
	0	0	0	0	0	0	0	0	24	0	0	24	24	0	0	24
amoku	0	0	0	0	0	0	0	0	5	0	0	5	5	0	Ō	5
	0	0	0	0	0	0	0	0	16	0	ò	16	16	ŏ	D	16
aniohale	223	0	0	223	Ö	Ō	Ŏ	Ö	Ö	Õ	Q .	0	223	0		
awaihae	192	0	Ō	192	ŏ	Ō	ñ	Ď	1	ů		-			0	223
aiopua	277	Ô	á	277	0	0	-			_	0	1	193	0	0	193
alamilo	30	0	0		_	Ú	0	0	0	0	0	0	277	0	0	277
ienie				30	0	0	0	0	0	0	0	0	30	0	0	30
	0	0	0	0	0	0	0	0	21	0	0	21	21	0	0	21
uukapu/Waimea/Kuhio Vi!	117	0	0	117	110	0	0	110	218	0	0	218	445	Ō	Ö	445
uupulehu	33	0	0	33	0	0	0	0	0	0	ō	0	33	ŏ	Ö	33
TOTAL	872	0	0	872	110	0	0	110	285	ō	Õ	285	1,267	ŏ	Ö	1,267
							<u> </u>				- -	-00	1,201	<u> </u>		1,207
AUAI																
nahola	532	0	0	532	46	0	0	46	0	0	0	0	578	0	0	578
anapepe	47	0	0	47	0	0	Ŏ	0	Ŏ	Ö	0	0	47			
ekaha	117	Õ	ŏ	117	Ö	0	0	Ö	0					0	0	47
uu Opae		0	Ö	0						0	0	0	117	0	0	117
TOTAL	696	Ö	0		0	0	0	0	1	0	0	1	1	0	0	1
	030	u_	v	696	46	0	0	46	1	0	0	1	743	0	0	743
OLOKAI																
oolehua	153	0	0	153	245		^	***								
alamaula					345	0	0	345	21	0	0	21	519	0	0	519
	167	0	0	167	70	0	0	70	3	0	0	3	240	0	0	240
apaakea	47	0	0	47	0	0	0	0	3	0	0	3 ·	50	0	ō	50
oomomi		0	0	0	3	0	0	3	O	Ö	0	Ō	3	Ď	Ö	3
ne Alii	0	0	0	27	0	0	D	Ō	Ö	Ď	Ö	ő	27	Ö	0	27
TOTAL	0 2 7		Ö	394	418	ŏ	Ö	418	27	o.	0	27				
		0			710			710	- 41	v	V	41	839	0	0	839
MAI	27	0				_										
anai	27	0	_	44	0	0	0	0	0	0	0	0	44	0		4.
TOTAL	27	0	0	**		Õ	Ö	ō	0	Ŏ		v			0	44
	27 394 44	0					J		eu eu	U	•			0	0	44
FATEWIDE TOTAL	27 394		0	44	0					-	0	0	- 44			
	27 394 44	0			1,091	0	0	1,091	413	0	0		9,980	0	2	9,978

HOMESTEAD AREA AND ISLANDWIDE APPLICATIONS WAITING LIST MONTHLY REPORT FOR THE MONTH ENDING December 31, 2022

AREA WAITING LIST

		RESID	DENCE			AGRICU	LTURE			PAST	URE		
DISTRICT AREA	Last Month	Add	Cancel	TOTAL	Last Month	Add	Cancel	TOTAL	Last Month	Add	Cancel	TOTAL	TOTAL
Oahu District	936	0	0	936	0	0	0	0	0	0	0	101112	936
Maui District	50	0	0	50	4	0	0	4	5	Ô	ñ	5	59
Hawaii District	127	0	0	127	28	0	ō	28	46	0	n	46	201
Kauai District	50	0	0	50	. 3	0	Ō	3	27	0	ñ	27	80
Molokai District	19	0	0	19	17	0	0	17	1	ō	Õ	1	37
TOTAL	1,182	0	0	1,182	52	0	0	52	79	0	0	79	1,313

ISLANDWIDE WAITING LIST

			RESID	ENCE			AGRICU	ILTURE			PAST	TURE		
ISLAND	_	Last Month	Add	Cancel	TOTAL	Last Month	Add	Cancel	TOTAL	Last Month	Add	Cancel	TOTAL	TOTAL
Oahu	,	10,215	15	3	10,227	3,969	2	1	3,970	0	Ö	0	0	14,197
Maui		3,879	3	3	3,879	4,722	2	1	4,723	626	1	1	626	9,228
Hawaii		5,882	3	1	5,884	7,313	5	1	7,317	1,916	Ô	Ö	1,916	15,117
Kauai		1,669	2	1	1,670	2,272	2	1	2,273	308	ñ	ō	308	4,251
Molokai		808	2	1	809	1088	1	0	1089	203	ō	Ö	203	- 2,101
Lanai		74	0	0	74	0	0	0	0	0	0	0	0	74
TOTAL		22,527	25	9	22,543	19,364	12	4	19,372	3,053	1	1	3,053	44,968

AREA AND ISLANDWIDE LISTS

	RE\$	AG	PAS	TOTAL
OAHU	11,163	3,970	0	15,133
MAUI	3,929	4,727	631	9,287
HAWAII	6,011	7,345	1,962	15,318
KAUAI	1,720	2,276	335	4,331
MOLOKAI	828	1,106	204	2 138
LANAI	74	0	0	74
TOTAL	23,725	19,424	3,132	46,281

ADDITIONS	
New Applications	31
Application Transfers	7
Lease Rescissions	0
App Reinstatements	0
HHC Adjustments	0
TOTAL	38

CANCELLATIONS	
New Lease Awards	2
Application Transfers	7
Succ'd and Cancel Own	5
Public Notice Cancel	0
Voluntary Cancellations	0
_ease Successorships	0
HHC Adjustments	0
Dec'd No Successor	0
Additional Acreage	0
NHQ Unqualified	0
TOTAL	14

HOMESTEAD AREA AND ISLANDWIDE APPLICATIONS WAITING LIST MONTHLY REPORT FOR THE MONTH ENDING

December 31, 2022

		DEOLD	ENGE			per 31,							
	L	RESID	ENCE			GRICU	LTURE			PAS	TURE		
OAHU DISTRICT	Last Month	Add	Cancel	TOTAL	Last Month	Add	Cancel	TOTAL	Last Month	Add	Cancel	TOTAL	TOTAL
Nanakuli	159	0	0	159	0	0	0	0	0	0	0	0	159
Waianae	138	0	0	138	0	0	0	0	0	0	0	ō	138
Lualualei	0	0	0	0	0	0	0	0	0	ō	ō	õ	0
Papakolea/Kewalo	66	0	0	66	0	0	0	0	Ō	ū	ō	ō	66
Waimanalo	548	0	0	548	0	0	0	o	Ō	ō	ō	å	548
Subtotal Area	936	0	0	936	0	0	0	0	ū	Ô	0	ő	936
Islandwide	10,215	15	3	10,227	3,969	2	1	3,970	ō	ō	ŏ	ŏ	14,197
TOTAL OAHU APPS	11,151	15	3	11,163	3,969	2	1	3,970	0	0	0		15,133
MAUI DISTRICT	•			•	.,		•	-,	•	•	·	•	10,100
Paukukalo	50	0	0	. 50	0	0	0	0	0	0	0	0	50
Kula	0	ō	ō	ő	4	ő	0	4	5	0	0	5	9
Subtotal Area	50	Ö	ō	50	4	ō	Ö	4	5	0	0	5	9 59
Islandwide	3,879	3	3	3,879	4,722	2	1	4,723	626	4	1	626	
TOTAL MAUI APPS	3,929	3	3	3,929	4,726	2	- i-	4,727	631	1	 -	631	9,228
HAWAII DISTRICT	0,020	•	•	0,020	7,120	_	•	7,121	031	'	•	031	9,267
Keaukaha/Waiakea	67	0	0	67	0	0	0	0	0	0			
Panaewa	Ó	0	0	0,	16	0	0	16	0	0	0	0	67
Humuula	0	0	0	0	0	0	0	0	0	0	-	_	16
Kawaihae	16	0	0	16	0	0	0	0	0	_	0	0	0
Waimea	44	0	Õ	44	12	0	0	12	-	0	0	0	16
Subtotal Area	127	0	0	127	28	0	0	28	46 46	0	0	46	102
Islandwide	5,882	3	1.	5,884	7,313	5	1	26 7,317		0	0	46	201
TOTAL HAWAII APPS	6,009	3	1	6,011	7,313	5	1	7,345	1,916 1,962	- 0	0	1,916	15,117
	0,000	•	•	0,011	7,541	J	,	1,545	1,502	U	U	1,962	15,318
KAUAI DISTRICT													
Anahola	42	0	0	42	3	0	0	3	20	0	0	20	65
Kekaha/Puu Opae	8	0	0	8	0	0	0	0	7	Ō	Ō	7	15
Subtotal Area	50	0	0	50	3	0	0	3	27	Ô	0	27	80
Islandwide	1,669	2	1	1,670	2,272	2	1	2,273	308	0	Ō	308	4,251
TOTAL KAUAI APP\$	1,719	2	1	1,720	2,275	2	1	2,276	335	0	0	335	4,331
MOLOKAI DISTRICT													1,000
Kalamaula	4	0	0	4	0	0	0	0	0	0	0	0	4
Hoolehua	8	Õ	ō	8	• 17	ō	Ö	17	1	ő	Ö	1	26
Kapaakea	6	Õ	Õ	6	0	ñ	ō	o ,.	ò	Ö	ő	Ö	6
One Alii	1	ō	ō	1	ō	ñ	ŏ	Ö	ő	Ö	0.	0	1
Subtotal Area	19	ŏ	ō	19	17	ō	Ŏ	17	1	0	0.	1	37
Islandwide	808	2	1	809	1,088	1	0	1,089	203	0	0	203	2,101
TOTAL MOLOKAI APPS	827	2	- i -	828	1,105		 0	1,106	204	0	0	203 -	2,101
LANAI DISTRICT		_	•	020	1,100	•	•	1,100	204	U	U	204	2,130
Islandwide	74	0	0	74	0	^		•		_			
TOTAL LANAI APPS	74	0	0	74	0	0	0	0	0	0	0		74
		_	_		_	_	0	0	0	0	0	0	74
TOTAL AREA ONLY	1,182	0	0	1,182	52	0	0	52	79	0	0	79	1,313
TOTAL ISLANDWIDE TOTAL STATEWIDE	22,527	25 25	9 9	22,543	19,364	12	4	19,372	3,053	1	1	3,053	44,968
TO TAL STATEWIDE	23,709	25	9	23,725	19,416	12	4	19,424	3,132	1	1	3,132	46,281

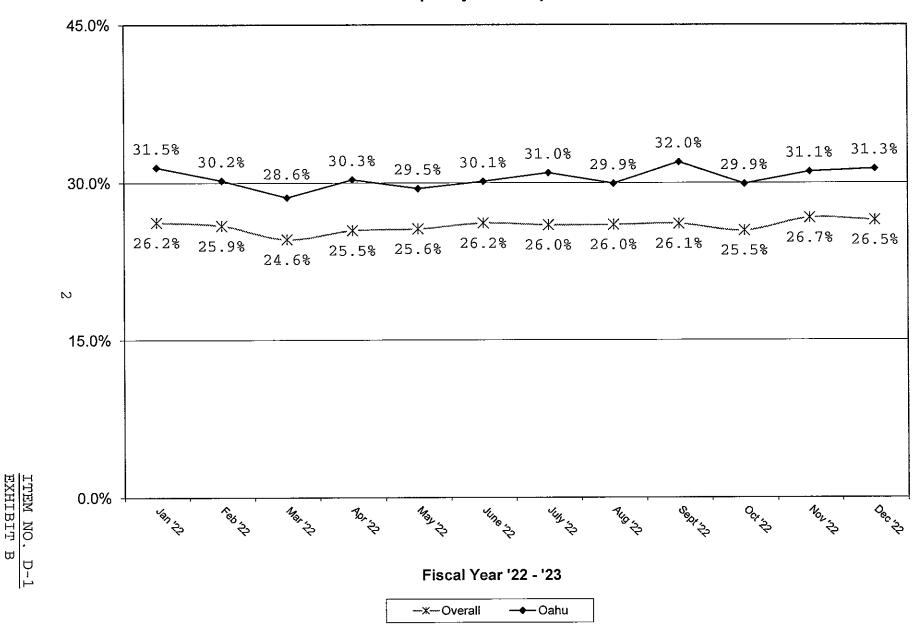
DELINQUENCY REPORT - STATEWIDE January 17, 2023 (\$Thousands)

	Total Outs	tanding (000s)	Total Deline	quency (000s)	30 Day	s (low) ((000s)	60 Days (I S K 90 Days	(High) (000s)	180 Days (\$	Severe) (000s)	% of To	
<u>DIRECT LOANS</u> OAHU	<u>No.</u> 379	Amt. 36,739	<u>No.</u> 122	Amt. 11,512	<u>No.</u> 21	<u>Amt.</u> 1,852	<u>No.</u> 9	<u>Amt.</u> 665	<u>No.</u> 24	<u>Amt.</u> 2,281	<u>No.</u> 68	<u>Amt.</u> 6,714	<u>No.</u> 32.2%	<u>\$</u> 31.3%
EAST HAWAII	201	12,105	61	4,040	12	578	3	158	7	344	39	2,960	30.3%	33.4%
WEST HAWAII	78	8,012	10	1,138	3	357	3	422	0	0	4	358	12.8%	14.2%
MOLOKAI	81	7,054	15	669	3	255	1	34	1	18	10	363	18.5%	9.5%
KAUAI	91	7,192	10	535	2	77	1	147	0	0	7	312	11.0%	7.4%
MAUI	<u>106</u>	<u>13,987</u>	<u>35</u>	<u>4,618</u>	<u>5</u>	<u>359</u>	<u>10</u>	<u>1,211</u>	<u>5</u>	<u>806</u>	<u>15</u>	<u>2,241</u>	33.0%	33.0%
TOTAL DIRECT	936 100.0%	85,088 100.0%	253 27.0%	22,511 26.5%	46 4.9%	3,478 4.1%	27 2.9%	2,637 3.1%	37 4.0%	3,449 4.1%	143 15.3%	12,947 15.2%	27.0%	26.5%
Advances (including RPT)	246	5,959	246	5,959	0	0	0	0	246	5,959			100%	100%
DHHL LOANS & Advances	1,182	91,047	499	28,470	46	3,478	27	2,637	283	9,408	143	12,947	42.2%	31.3%
LOAN GUARANTEES as of June 30														
SBA	2	67	0	0	0	0	0	0	0	0			0.0%	0.0%
USDA-RD	274 32	35,831 893	43	6,613 429	0 0	0	0 0	0	43 16	6,613 429			15.7% 50.0%	18.5% 48.0%
Habitat for Humanity Maui County	32 5	693 74	16 0	429	0	0	0	0	0	429			0.0%	0.0%
Nanakuli NHS	1	74	1	7	0	0	0	0	1	7			100.0%	100.0%
City & County	10	204	10	204	0	0	0	0	10	204			100.0%	100.0%
FHA Interim	6	1,366	0	0	0	0	0	0	0	0			0.0%	0.0%
OHA	1	6	1	6	0	0	Ö	Ö	<u>1</u>	<u>6</u>			100.0%	100.0%
TOTAL GUARANTEE	<u>331</u>	38,448	<u>71</u>	<u>7,259</u>	<u>0</u>	<u>0</u>	<u>0</u>	<u>o</u>	<u>71</u>	7,259			<u>21.5%</u>	<u>18.9%</u>
PMI Loans	124	17,218	5	904	1	129	1	86	3	689			4.0%	5.3%
HUD REASSIGNED for Recovery	126	13,591	101	11,833	1	10	1	11	5	397	94	11,416	80.2%	87.1%
FHA Insured Loans	<u>2,941</u>	<u>533,887</u>	<u>213</u>	33,274	<u>o</u>	<u>0</u>	<u>o</u>	<u>0</u>	<u>213</u>	33,274			<u>7.2%</u>	<u>6.2%</u>
TOTAL INS. LOANS	3,191	564,696	<u>319</u>	46,011	2	<u>139</u>	<u>2</u>	<u>97</u>	<u>221</u>	34,360	<u>94</u>	<u>11,416</u>	<u>10.0%</u>	<u>8.1%</u>
OVERALL TOTALS(EXC Adv/RP	4,458	688,232	643	75,781	48	3,617	29	2,733	329	45,069	237	24,363	14.4%	11.0%
ADJUSTED TOTALS	4,704	694,190	889	81,740	48	3,617	29	2,733	575	51,028	237	24,363		11.8%

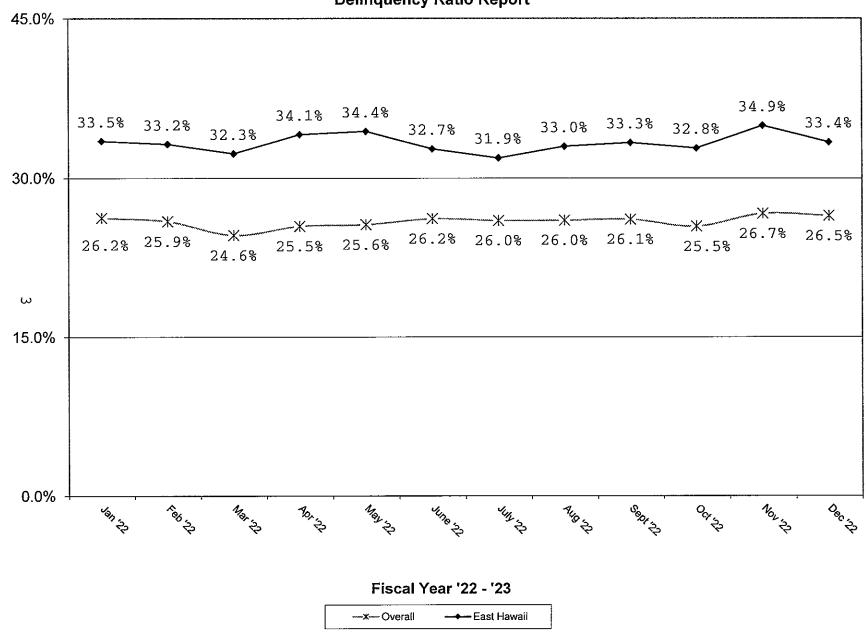
Note: HUD 184A loan program has 515 loans, with a total outstanding principal balance of \$112,252,547 as of June 30, 2022. 15 Loans, totaling \$3,590,830 are delinquent.

The deferred interest for 482 loans comes out to \$2,108,765.34 as of 12/31/2022.

OAHU Direct Loans Delinquency Ratio Report



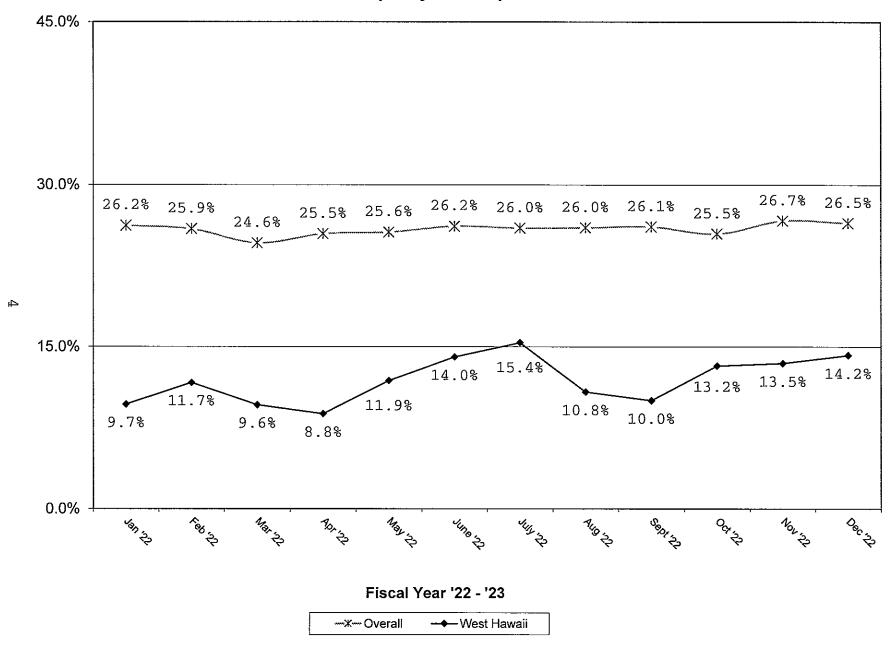
EAST HAWAII
Direct Loans
Delinquency Ratio Report



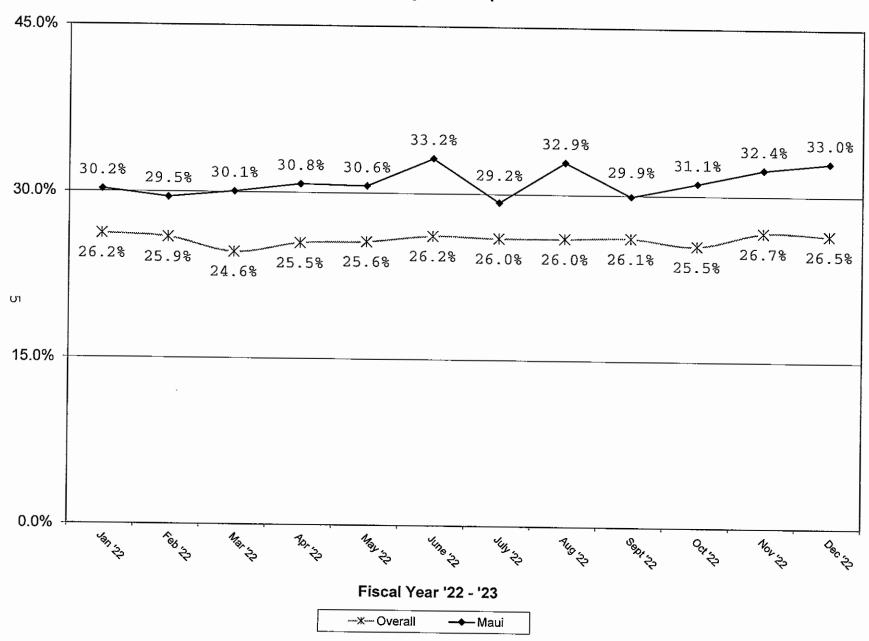
ITEM NO. EXHIBIT B

D-1

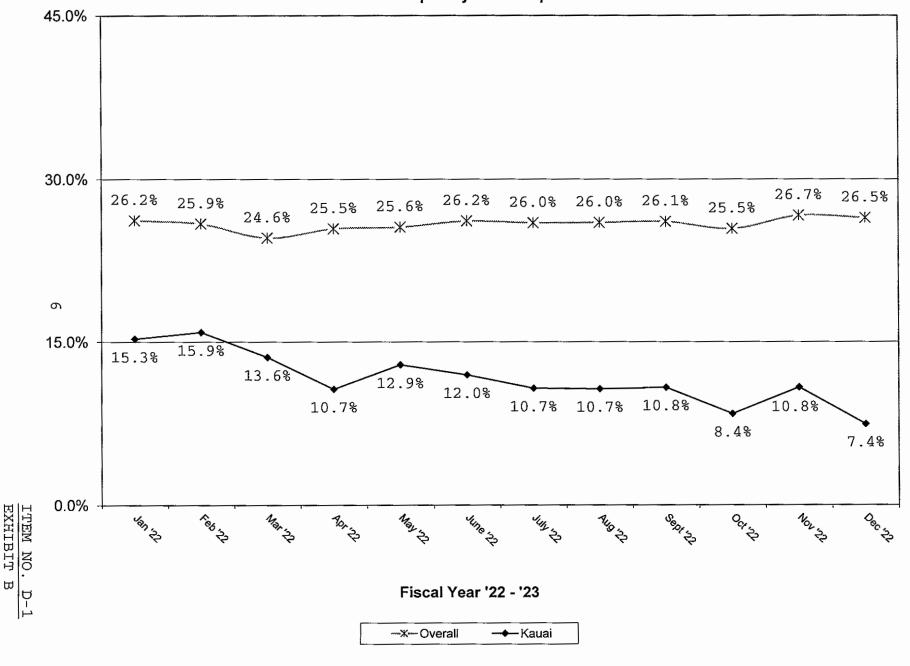
WEST HAWAII Direct Loans Delinquency Ratio Report



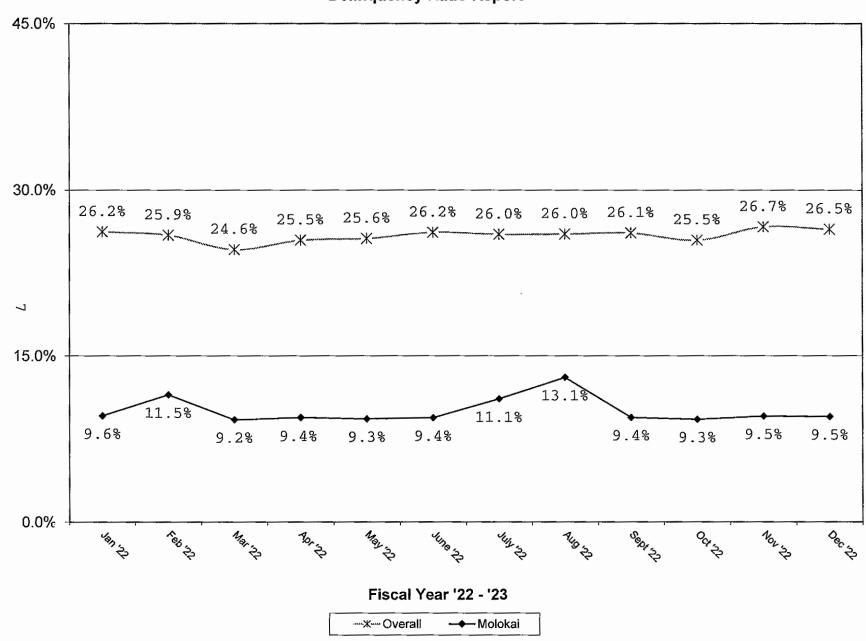
MAUI Direct Loans Delinquency Ratio Report



KAUAI Direct Loans Delinquency Ratio Report



MOLOKAI Direct Loans Delinquency Ratio Report



Щ

January 17, 2023

SUBJECT: DHHL Guarantees for FHA Construction Loans

DISCUSSION: The Department issues guarantees to FHA lenders

during the construction period of a home, as FHA does not insure the loan until the home is completed. The loan term for these loans do not exceed fifteen (15) months from the date of loan signing. The following

FHA Interim Construction loans were issued

guarantees:

*Note: FHA loans are insured by the U.S. Department of

Housing and Urban Development (HUD) and do not impact

the State's guaranty ceiling.

LEASE NO.	AREA	<u>LESSE</u> E	Loan Amount	Date <u>Approved</u>
3947	Waimanalo	Duran, Monica K.	\$369,848	12/1/22
7058	Puu Pulehu	Kamauu, Dale I.	\$223,625	12/23/22

	No.	<u>Balance</u>
FY Ending 6/30/22	5	\$ 1,522,381
Previous Months This Month FY '22-'23 to date	2 	\$ 727,497 593,473
ri 22-23 to date	4	\$ 1,320,970

DEPARTMENT OF HAWAIIAN HOME LANDS

January 17, 2023

TO: Chairman and Members, Hawaiian Homes Commission

THROUGH: Juan Garcia, HSD Administrator

Homestead Services Division

FROM: Dean Oshiro, Loan Services Manager

SUBJECT: Approval of Consent to Mortgage

RECOMMENDED MOTION/ACTION

To approve the following consents to mortgages for Federal Housing Administration (FHA) insured loans, Department of Veterans Affairs (VA) loans, United States Department of Agriculture, Rural Development (USDA, RD) guaranteed loans, United States Housing and Urban Development (HUD 184A) guaranteed loans and Conventional (CON) loans insured by private mortgage insurers.

DISCUSSION

PROPERTY	LESSEE	LENDER	LOAN AMOUNT
OAHU			
Nanakuli Lease No. 3799 TMK: 1-8-9-009:016	KALEIKULA-KELE, Malisa M. (Cash Out Refi) FHA		\$ 199,000
Kewalo Lease No. 2168 TMK: 1-2-4-042:027	YIM, Edith W. (Cash Out Refi) FHA	Click N' Close, Inc.	\$ 189,000
Nanakuli Lease No. 3084 TMK: 1-8-9-005:029	TABALI, James P. (Cash Out Refi) FHA	HomeStreet Bank	\$ 311,400

OAHU

Princess Kahanu Estates Lease No. 8508 TMK: 1-8-7-042:123	KAHIAMOE-TERUKINA, Lance A. (Purchase)VA	Department of Veterans Affairs	\$ 375,000
MAUI)
Waiehu Lease No. 5945 TMK: 2-3-2-021:018	LONO, Howard M. (Cash Out Refi) FHA	Click N' Close, Inc.	\$ 392,000
Waiehu Kou II Lease No. 9447 TMK: 2-3-2-022:009	MCGUIRE, Celice K. K. N. A. A. (Purchase) FHA		\$ 220,000
<u>KAUAI</u>			
Kekaha Lease No. 11357 TMK: 4-1-2-017:028	FUJINAKA, Katrina (Purchase)FHA	V.I.P. Mortgage Inc.	\$ 450,751
Anahola Lease No. 6488 TMK: 4-4-8-020:059	BLACKSTAD, Tiffany K. P. (Purchase)FHA	SecurityNat- ional Mortg- age Co.	
Hanapepe Lease No. 9908 TMK: 4-1-8-018:027	POE, Lorna L. & POE, Kaulana J. (Cash Out Refi) FHA	ional Mortg-	\$ 184,000
HAWAII		;	
Keaukaha Lease No. 6296 TMK: 3-2-1-021:105	HOOPII, Carrie K. (Cash Out Refi) FHA	V.I.P. Mortgage Inc.	\$ 237,000

RECAP	NO.	FHA <u>AMOUNT</u>	NO.		VA AMOUNT
FY Ending 6/30/22	381	\$ 125,173,653	10	\$	4,610,852
Prior Months This Month Total FY '22-'23	9.	\$ 34,487,602 2,490,151 36,977,753	1	·	819,375 375,000 1,194,375
1		HUD 184A AMOUNT			USDA-RD AMOUNT
FY Ending 6/30/22	54	\$ 16,015,743	5	\$	1,134,606
Prior Month's This Month	0	\$ 4,745,510 0	2	\$	0
Total FY \22-\23	- 14	\$ 4,745,510	2	\$	671,858

DEPARTMENT OF HAWAIIAN HOME LANDS

January 17, 2023

TO:

Chairman and Members, Hawaiian Homes Commission

THROUGH:

Juan Garcia, HSD Administrator

Homestead Services Division

FROM:

Dean Oshiro, Loan Services Branch Manager

SUBJECT: Ratification of Loan Approvals

RECOMMENDED MOTION/ACTION

To ratify the approval of the following loan previously approved by the Chairman, pursuant to section 10-2-17, Ratification of Chairman's action, of the Department of Hawaiian Home Lands Administrative Rules.

LESSEE	LEASE NO.	& AREA	LOAN TERMS
		<u> </u>	<u> </u>

Kalaniopio, William 9835, Kawaihae NTE \$134,000 @ 4% K., Jr.

interest per annum, NTE \$640 monthly, repayable over 30 years.

Loan Purpose: Refinance Contract of Loan No. 19158 to reduce the interest rate due to financial hardship. Original loan amount of \$158,280 @ 4.5% per annum, \$880 monthly, repayable over 25 years. A contested case hearing was not held for this

LESSEE

LEASE NO. & AREA LOAN TERMS

Caldeira, Heidi K. 8674, Anahola

NTE \$78,500 @ 4%

interest per annum, NTE \$375 monthly, repayable

over 30 years.

Loan Purpose: Refinance Contract of Loan No. 18942 to reduce the interest rate due to financial hardship.

Original loan amount of \$99,729 @ 4.5% per annum,

\$555 monthly, repayable over 25 years. A contested case hearing was not held for this

account.

Johnson, Joshua 10379, WK-IV

NTE \$199,500 @ 4%

interest per annum, NTE \$953 monthly, repayable

over 30 months.

Loan Purpose: Purchase existing improvements in conjunction

with a new lease award.

REFINANCE	NO.	LOAN AMOUNT
FY Ending 6/30/22 Prior Months This Month Total FY '22-'23	6 6 <u>2</u> 8	\$ 1,275,214 695,925 212,500 \$ 908,425
REPAIR	<u>NO.</u>	LOAN AMOUNT
FY Ending 6/30/22 Prior Months This Month Total FY '22-'23	0 0 <u>0</u>	\$ -0- -0- -0- \$ -0-
HOME CONSTRUCTION	NO.	LOAN AMOUNT
FY Ending 6/30/22 Prior Months This Month Total FY '22-'23	1 0 0 0	\$ 250,000 -0- -0- \$ -0-
FARM	NO.	LOAN AMOUNT
FY Ending 6/30/22 Prior Months This Month Total FY '22-'23	0 0 0	\$ -0- -0- -0- \$ -0-
TRANSFER WITH LOAN	NO.	LOAN AMOUNT
FY Ending 6/30/22 Prior Months This Month Total FY '22-'23	1 1 0 1	\$ 133,000 143,000 143,000 \$ 143,000
AWARD	NO.	LOAN AMOUNT
FY Ending 6/30/22 Prior Months This Month Total FY '22-'23	3 0 1 1	\$ 469,550 -0- 199,500 \$ 199,500
OTHER	NO.	LOAN AMOUNT
FY Ending 6/30/22 Prior Months This Month Total FY '22-'23	0 0 0 0	\$ -0- -0- -0- \$ -0-

DEPARTMENT OF HAWAIIAN HOME LANDS

January 17, 2023

TO: Chairman and Members, Hawaiian Horges Commission

THROUGH: Juan Garcia, HSD Administrator

FROM: Nicole F. Bell, Specialist V

Application Branch, Homestead Services Division

SUBJECT: Approval of Homestead Application Transfers/Cancellations

RECOMMENDED MOTION/ACTION

To approve the transfers and cancellations of applications from the Application Waiting Lists for reasons described below:

DISCUSSION

1. Requests of Applicants to Transfer

WAIMANALO AREA / OAHU ISLAN	DWIDE RESIDEN'	rial Lease	LIST	
LAU, Beverly Ann	02/20/1976	HAWAII	RES	08/23/2022
OAHU ISLANDWIDE AGRICULTURA	L LEASE LIST			
ALONZO, Alvin R.	05/05/2015	KAUAI	AGR	11/15/2022
SEE, Shandon K.W.Y.	06/18/2020	MAUI	AGR	08/26/2022
OAHU ISLANDWIDE RESIDENTIAL	LEASE LIST			
ALONZO, Alvin R.	05/05/2015	KAUAI	RES	11/15/2022
ALONZO, Raymond J.	12/29/2015	KAUAI	RES	11/15/2022
KEKAWA, Shalee K.	03/30/1999	IIAWAH	RES	08/23/2022
MENO, Tichelle K.	04/12/2013	HAWAII	RES	08/23/2022

HAWAII ISLANDWIDE RESIDENTIAL LEASE LIST

ROJAS, Lisa L.K.

10/07/1998 OAHU RES

08/12/2022

KAUAI ISLANDWIDE RESIDENTIAL LEASE LIST

PANG, John K.

05/30/1990 OAHU

RES

08/23/2022

2. Deceased Applicants

NONE FOR SUBMITTAL

3. Awards of Leases

WAIMANALO AREA / OAHU ISLANDWIDE RESIDENTIAL LEASE LIST

KAPULE, Maminette P.

Assigned Residential Lease #12981, Lot 37 in Kakaina, Oahu dated 11/30/2022. Remove application dated 12/20/1971.

MEDINA, Bernardson C.

Assigned Residential Lease #12983, Lot 9 in Kakaina, Oahu dated 11/30/2022. Remove application dated 08/07/1962.

WAIMEA AREA / HAWAII ISLANDWIDE AGRICULTURAL LEASE LIST

BLOCK, Beatrice N.

Assigned Agricultural Lease #12988, Lot 66 in Maku'u, Hawaii dated 10/25/2022. Remove application dated 04/05/1972.

KAUAI ISLANDWIDE RESIDENTIAL LEASE LIST

ASANO, Deborah R.

Assigned Residential Lease #12990, Lot 7 in Pi'ilani Mai Ke Kai (Anahola), Kauai dated 11/22/2022. Remove application dated 01/08/1991.

DEPARTMENT OF HAWAIIAN HOME LANDS

January 17, 2023

TO:

Chairman and Members, Hawaiian Homes Commission

THROUGH: Juan Garcia, HSD Administrator

FROM:

Nicole F. Bell, Specialist V

Application Branch, Homestead Services Division

SUBJECT: Approval to Certify Applications of Qualified Applicants for

the month of December 2022

RECOMMENDED MOTION/ACTION

To approve the certification of applications of qualified applicants for the month of December 2022. The Department has verified the native Hawaiian blood quantum requirement of each applicant according to section 10-3-2 of the Hawaii Administrative Rules.

DISCUSSION

At its October 2020 regular meeting, the Hawaii Homes Commission adopted the recommendation of the HHC Investigative Committee on the Native Hawaiian Qualification Process to recall to the HHC, pursuant to Hawaii Administrative Rules § 10-2-16(a), the authority to accept the Native Hawaiian Quantum (NHQ) determination for an individuals as a function requiring the exercise of judgement or discretion. The recommendation included a process to implement the Commission's review and acceptance of NHO determinations. These applicants have been deemed by the Department to have met the native Hawaiian blood quantum requirement through the kumu 'ohana process.

OAHU ISLANDWIDE AGRICULTURAL LEASE LIST

PUU, John C.K.

11/17/2022

OAHU ISLANDWIDE RESIDENTIAL LEASE LIST

CABRINHA, Jacob K.

11/17/2022

PUU, John C.K.

11/17/2022

KANAHELE-MOSSMAN, Huihui L. 11/16/2022 HAWAII ISLANDWIDE RESIDENTIAL LEASE LIST YAMAMOTO, Danny K., Jr. 11/15/2022 KAUAI ISLANDWIDE AGRICULTURAL LEASE LIST WONG, Vallendee N. 11/21/2022 KAUAI ISLANDWIDE RESIDENTIAL LEASE LIST WONG, Vallendee N. 11/21/2022
YAMAMOTO, Danny K., Jr. 11/15/2022 KAUAI ISLANDWIDE AGRICULTURAL LEASE LIST WONG, Vallendee N. 11/21/2022 KAUAI ISLANDWIDE RESIDENTIAL LEASE LIST
KAUAI ISLANDWIDE AGRICULTURAL LEASE LIST WONG, Vallendee N. 11/21/2022 KAUAI ISLANDWIDE RESIDENTIAL LEASE LIST
WONG, Vallendee N. 11/21/2022 KAUAI ISLANDWIDE RESIDENTIAL LEASE LIST
KAUAI ISLANDWIDE RESIDENTIAL LEASE LIST
WONG, Vallendee N. 11/21/2022
MOLOKAI ISLANDWIDE AGRICULTURAL LEASE LIST
ENGLISH, Fumiko D.K. 11/22/2022
MOLOKAI ISLANDWIDE RESIDENTIAL LEASE LIST
ENGLISH, Fumiko D.K. 11/22/2022
Previous Cumulative Total for Current FY 501 Current Month's Total 9
Fiscal Year Total: July 2022-June 2023 510

DEPARTMENT OF HAWAIIAN HOME LANDS

January 17, 2023

TO: Chairman and Members, Hawaiian Homes Commission

THROUGH: Juan Garcia, Administrator

Homestead Services Division

FROM: Ross K. Kapeliela, Acting ODO Supervisor

Homestead Services Division

SUBJECT: Approval of Assignment of Leasehold Interest

RECOMMENDED MOTION/ACTION

1. To approve the assignment of the leasehold interest, pursuant to Section 208, Hawaiian Homes Commission Act, 1920, as amended, and subject to any applicable terms and conditions of the assignment, including but not limited to the approval of a loan.

2. To approve and accept that transferees are of no less than the required 25% or 50% Hawaiian ancestry as appropriate pursuant to Section 208, Hawaiian Homes Commission Act, 1920, as amended.

DISCUSSION

Eight (8) assignments of lease.

 Lessee Name: Glynn L. U. Akina Res. Lease No. 9444, Lot No. 6

Lease Date: 6/1/2000

Area: Waiehu Kou II, Maui

Property Sold & Amount: Yes, \$250,000.00 Improvements: 3 bedroom, 2 bath dwelling

Transferee Name: Keoni K. Akahi

Relationship: Son Loan Assumption: N/A

Applicant: Yes, Maui IW Res., 9/10/2009

Reason for Transfer: "Moving off island." Special Condition: Transferee to obtain funds to pay purchase

price. See simultaneous transfer below.

2. Lessee Name: Keoni K. Akahi

Res. Lease No. 9444, Lot No. 6

Lease Date: 6/1/2000

Area: Waiehu Kou II, Maui

Property Sold & Amount: Yes, \$250,000.00 Improvements: 3 bedroom, 2 bath dwelling

Transferee Name: Kuakea K. Akahi

Relationship: Son Loan Assumption: N/A

Applicant: No

Reason for Transfer: "Transfer lease to son." Special Condition: Transferee to obtain funds to pay purchase

price.

3. Lessee Name: Isaac K. Kalua, III Res. Lease No. 11213, Lot No. 4

> Lease Date: 10/15/2016 Area: Kakaina, Oahu

Property Sold & Amount: Yes, \$625,000.00 Improvements: 4 bedroom, 3 bath dwelling

Transferee Name: Kapiolani A. Nolan

Relationship: None Loan Assumption: N/A

Applicant: Yes, Oahu IW Res., 5/17/2022

Reason for Transfer: "Financial reasons." Special Condition: Transferee to obtain funds to pay purchase

price.

4. Lessee Name: Brett K. Kanahele Res. Lease No. 11357, Lot No. 28

Lease Date: 11/22/2006 Area: Kekaha, Kauai

Property Sold & Amount: Yes, \$450,000.00 Improvements: 4 bedroom, 2 bath dwelling

Transferee Name: Roy K. Apo

Relationship: None Loan Assumption: N/A

Applicant: Yes, Kauai IW Res., 11/18/2004

Reason for Transfer: "Moving off island and due to divorce and separation." Special Condition: Transferee to obtain funds to pay purchase price. See simultaneous transfer below.

5. Lessee Name: Roy K. Apo

Res. Lease No. 11357, Lot No. 28

Lease Date: 11/22/2006 Area: Kekaha, Kauai

Property Sold & Amount: No, \$450,000.00 Improvements: 4 bedroom, 2 bath dwelling

Transferee Name: Katrina K. A. Fujinaka

Relationship: Daughter Loan Assumption: N/A

Applicant: No

Reason for Transfer: "Giving lease to relative." Special Condition: Transferee to obtain funds to pay purchase

price.

6. Lessee Name: Elizabeth K. Namuo Res. Lease No. 6601, Lot No. 41

Lease Date: 6/30/1994 Area: Anahola, Kauai

Property Sold & Amount: No, N/A

Improvements: 4 bedroom, 2 bath dwelling

Transferee Name: Elizabeth K. Namuo & Sunday Lee A. U. Namuo

Relationship: Lessee & Daughter

Loan Assumption: Yes

Applicant: No

Reason for Transfer: "Adding relative to lease." HHC approved refinance of loan under Transferees on November 21, 2022.

7. Lessee Name: Donna Lee M. Tokuoka Res. Lease No. 8860, Lot No. 19

> Lease Date: 5/1/2000 Area: Hanapepe, Kauai

Property Sold & Amount: No, N/A

Improvements: 4 bedroom, 2-1/2 bath dwelling

Transferee Name: Duelane K. Rita

Relationship: Daughter Loan Assumption: N/A

Applicant: Yes, Kauai IW Res., 8/23/1991

Reason for Transfer: "Giving lease to relative."

8. Lessee Name: Margaret K. Keahi-Leary Agr. Lease No. 6035, Lot No. 42-B-1-E

Lease Date: 12/1/1985 Area: Hoolehua, Molokai

Property Sold & Amount: No, N/A

Improvements: N/A

Transferee Name: David H. K. Gomes

Relationship: Nephew Loan Assumption: N/A

Applicant: Yes, Molokai IW Agr., 1/16/2018

Reason for Transfer: "Giving lease to relative."

Assignments for the Month of January `23	8
Previous FY '22 - '23 balance	<u>108</u>
FY '22 - '23 total to date	116
Assignments for FY '21 - '22	220

DEPARTMENT OF HAWAIIAN HOME LANDS

January 17, 2023

TO:

Chairman and Members, Hawaiian Homes Commission

THROUGH:

Juan Garcia, Administrator /

Homestead Services Division

FROM:

Ross K. Kapeliela, Acting ODO Supervisor

Homestead Services Division

SUBJECT: Approval of Amendment of Leasehold Interest

RECOMMENDED MOTION/ACTION

To approve the amendment of the leasehold interest listed below.

DISCUSSION

Eight (8) amendments of lease.

1. Lessee:

Saint Mathew Kaluahine

Res. Lease No.:

3348

Lot No., Area, Island: 36-B, Anahola, Kauai

Amendment:

To amend the lease to incorporate the currently used terms, covenants and conditions to the lease and to

extend the lease term to an aggregate term of 199 years.

2. Lessee:

Brett K. Kanahele

Res. Lease No.:

11357

Lot No., Area, Island:

28, Kekaha, Kauai

Amendment:

To amend the lease to release the

10 year retention period

established for the Native Hawaiian

Housing Block Grant.

3. Lessee: Norman A. Pilialoha

> Res. Lease No.: 258

Lot No., Area, Island: 19-A, Nanakuli, Oahu

Amendment: To amend the lease title and

> lessor's name, update the property description, to incorporate the currently used terms, conditions, and covenants to the lease, and to

extend the lease term to an aggregate term of 199 years.

4. Lessee: Harry K. Purdy, III

Agr. Lease No.: 106

Lot No., Area, Island: 4, Hoolehua, Molokai

Amendment: To amend the lease to incorporate

> the currently used terms, covenants and conditions to the lease and to

extend the lease term to an aggregate term of 199 years.

5. Lessee: Rowena P. Smith

> Res. Lease No.: 4689

Lot No., Area, Island: 12, Anahola, Kauai

Amendment:

To amend the lease tenancy from tenants-in-common to joint tenants.

6. Lessee: James P. Tabali

> Res. Lease No.: 3084

Lot No., Area, Island: 114, Nanakuli, Oahu

Amendment: To amend the lease to incorporate the currently used terms, covenants

and conditions to the lease and to

extend the lease term to an aggregate term of 199 years.

7. Lessee: Keven L. Valente

Res. Lease No.: 3757

Lot No., Area, Island:

Amendment:

108, Waimanalo, Oahu

To amend the lease to incorporate the currently used terms, covenants and conditions to the lease and to update the property description.

8.	Lessee: Res. Lease No.:	Alan M. L. K. Yee, Jr. 2251
	Lot No., Area, Island:	13, Waimanalo, Oahu
	Amendment:	To amend the lease tit
		lessor's name and to i
		the gurrently word to

2251
13, Waimanalo, Oahu
To amend the lease title and
lessor's name and to incorporate
the currently used terms,
conditions, and covenants to the

conditions, and covenants to the lease, and to extend the lease term to an aggregate term of 199 years.

Amendments for the Month of January '23	8
Previous FY '22 - '23 balance	49
FY '22 - '23 total to date	<u> </u>
Amendments for FY '21 - '22	133

DEPARTMENT OF HAWAIIAN HOME LANDS

January 17, 2023

TO: Chairman and Members, Hawaiian Homes Commission

THROUGH: Juan Garcia, Administrator /

Homestead Services Division

FROM: Ross K. Kapeliela, Acting ODO Supervisor

Homestead Services Division

SUBJECT: Approval to Issue a Non-Exclusive License for Rooftop

Photovoltaic Systems for Certain Lessees

RECOMMENDED MOTION/ACTION

To approve the issuance of a non-exclusive license to allow the Permittee to provide adequate services related to the installation, maintenance, and operation of a photovoltaic system on the premises leased by the respective Lessees.

The non-exclusive license is necessary as the Lessee can not issue his/her own licenses.

DISCUSSION

One (1) non-exclusive license.

1. Lessee: Anne N. H. Ota

Res. Lease No.: 11156

Lot No., Area, Island: 49, Anahola, Kauai

Permittee: Sunrun Installation Services, Inc.

Non-Exclusive License for the Month of January '23 1 Previous FY '22 - '23 balance $\frac{47}{48}$

Non-Exclusive License for FY '21 - '22

53

DEPARTMENT OF HAWAIIAN HOME LANDS

January 17, 2023

TO: Chairman and Members, Hawaiian Homes Commission

THROUGH: Juan Garcia, HSD Administrator

Homestead Services Division

FROM: Ross K. Kapeliela, Acting District Supervisor

Oahu District Office

Homestead Services Division

SUBJECT: Commission Designation of Successor -

DANNY K. PALIMOO, Residential Lease No. 2231,

Lot No. 161, Kewalo, Oahu

RECOMMENDED MOTION/ACTION

1. To approve the designation of Wanda Pilialoha Perry Palimo'o (Wanda) as successor to Residential Lease No. 2231, Lot No. 161, Kewalo, Oahu (Lease), for the remaining term of the Lease;

- 2. To approve and accept that Wanda is of no less than the required 25% Hawaiian ancestry and is therefore a qualified successor pursuant to Section 209 of the Hawaiian Homes Commission Act, 1920, as amended;
- 3. To stipulate that Wanda's successorship right and interest in the Lease do not vest until Wanda has signed that:
 (i) Transfer Through Successorship of Lease; (ii) Lease Addendum; and such necessary and appropriate instruments; and that if Wanda does not sign all such documents on or before March 31, 2023 (the Deadline), that the Commission's selection of Wanda as the successor is automatically revoked;
- 4. To authorize the Department to extend the Deadline up to 60 days for good cause;
- 5. To declare that if Wanda's selection as the successor is revoked, the Commission will consider other successorship claims to the leasehold interest received prior to the public notice closing date of April 7, 2023; and if there

are no eligible successors from these respondents, then under Section 209(a) of the Hawaiian Homes Commission Act, 1920, as amended, "...the land subject to the lease shall resume its status as unleased Hawaiian home lands and the department is authorized to lease the land to a native Hawaiian as provided by the Act;" and

6. To amend the lease title and Lessor's name, to update property description to include a new 10 ft wide sewer easement, to incorporate the currently used terms, covenants, and condition to the lease, and to extend the term to an aggregate term of 199 years.

DISCUSSION

Danny K. Palimoo (Decedent) succeeded to the Lease on July 10, 2002.

On September 14, 2022, the Decedent passed away without naming a successor to his lease.

On November 21, 2022, the Department received the decedent's death certificate.

In compliance with Administrative Rule 10-3-63, the Department published legal notices in the Honolulu Star-Advertiser, the Hawaii Tribune Herald, the West Hawaii Today, The Maui News, and The Garden Island newspapers on December 7, 14, 21, and 28, 2022, to notify all interested, eligible and qualified heirs of the Decedent to submit their successorship claims to the Lease.

The Department received a successorship claim from the Decedent's wife, Wanda, who has been determined to be of at least 25% Hawaiian ancestry and is thus eligible for successorship to the Lease.

The Department also received a successorship claim from the Decedent's son, Dennis Wailana Kaena Palimoo (Dennis), who has been determined to be of at least 25% Hawaiian ancestry and is thus eligible for successorship to the Lease.

Pursuant to Section 209 of the Hawaiian Homes Commission Act of 1920, as amended (Act), when a lessee fails to designate a successor, the commission is authorized to terminate this lease or to continue the lease by designating a successor. Section 209

states in part that the department may select from only the following qualified relatives of the decedent:

- 1. Husband or wife; or
- If there is no husband or wife, then the children; or
- 3. If there is no husband, wife, or child, then the grandchildren; or
- 4. If there is no husband, wife, child, or grandchild, then the brothers or sisters; or
- 5. If there is no husband, wife, child, grandchild, brother, or sister, then from the following relatives of the lessee who are native Hawaiian: father and mother, widows or widowers of the children, widows or widowers of the brothers and sisters, or nieces and nephews.

Pursuant to Section 209, Wanda has the highest priority to succeed to the leasehold interest and is presently occupying the home. Should Wanda not succeed to the leasehold interest, Dennis' successorship claim, along with other claims received prior to the public notice closing date of April 7, 2023, shall subsequently be considered.

Improvements to the homestead lot consist of a 4 bedroom and 1--1/2 bath, single family dwelling, which was constructed in 1974.

There are no outstanding loans. The real property tax is current, and the next assessment will be due in February 2023. The lease rent account has a credit balance of \$2 dollars.

The Department requests approval of its recommendation.

DEPARTMENT OF HAWAIIAN HOME LANDS

January 17, 2023

TO: Chairman and Members, Hawaiian Homes Commission

THROUGH: Juan Garcia, Administrator

Homestead Services Division

FROM: Erna Kamibayashi, Kauai District Office Supervisor

Homestead Services Division

SUBJECT: Request for Additional Time Extension in the Matter of

Commission Designation of Successor, Pohaikealoha Dymond, Residential Lease No. 11042, Lot No. UNDV041,

Anahola, Kauai

RECOMMENDED MOTION/ACTION

To approve the request for an additional 120 days to be added to the Time Extension currently provided to complete the transfer through successorship from Pohaikealoha Dymond to her daughters, Nicole I.P. Doversola and Kollett E.M.M. Doversola, as successors to Residential Lease No. 11042, Lot No. UNDV041, Anahola, Kauai for the remaining term of the lease

DISCUSSION

On May 16, 2022, the Hawaiian Homes Commission approved the selection of Nicole I.P. Doversola (Nicole) and Kollett E.M.M. Doversola (Kollett) to succeed to their mother Pohaikealoha Dymond's Department of Hawaiian Home Lands Residential Lot Lease No. 11042, Lot No. UNDV041, located in Anahola, Kauai (Exhibit A)

The Commission's selection of Nicole and Kollett stipulated that their right and interest in the lease does not vest until Nicole and Kollett have signed that: (i) Transfer Through Successorship of Lease; (ii) Lease Addendum; and such necessary and appropriate instruments; and that if Nicole and Kolett did not sign all such documents on or before July 31, 2022 (the deadline) that the Commission's selection of Nicole and Kollett as successors would be automatically revoked. The

Commission also authorized the Department to extend the Deadline up to 60 days for good cause, not to exceed September 30, 2022.

The named successors, through largely no fault of their own, could not meet the extended execution deadline of September 30, 2022, and as such, the Department is requesting an additional extension of 120 days be granted for good cause not to exceed January 31, 2023.

While the subject Anahola lease is under the purview of the Kauai District Office, on-island staff requested assistance from the Oahu District Office (ODO) to obtain signatures of the designated successors as Kollett currently resides in Las Vegas, Nevada and Nicole lives on Oahu.

On September 19, 2022, ten (10) days before the expiration date of the extended Deadline, the ODO mailed the lease to Kollett who signed and subsequently returned the document on November 22, 2022. Unfortunately, the ODO inadvertently failed to simultaneously mail a copy of the lease to Nicole to be executed in counterpart. The ODO has already reached out to Nicole and will work to resolve this issue immediately.

The Department respectfully requests approval of its recommendation.

DEPARTMENT OF HAWAIIAN HOME LANDS

January 17, 2023

TO: Chairman and Members, Hawaiian Homes Commission

THROUGH: Juan Garcia, HSD Administrator

Homestead Services Division

FROM: Ross K. Kapeliela, Acting ODO Supervisor

Homestead Services Division

SUBJECT: Approval of Subdivision and Transfer of a Portion of

Residential Lease No. 2907, Lot No. 30, Nanakuli, Oahu

- JACOB JOHN KU, JR.

RECOMMENDED MOTION/ACTION

- 1. To approve the request of Jacob J. Ku, Jr. (Jacob, Jr.) to subdivide Department of Hawaiian Home Lands Residential Lease No. 2907, Lot No. 30, Nanakuli, Oahu, consisting of 0.53 acres (23,087 square feet), and further identified as TMK (1) 8-9-006-:010 into Lots 30-A and 30-B, provided that the Lessee is responsible for all costs incurred in the processing and obtaining of the subdivision, including but not limited to surveying fees, fees imposed by the City and County of Honolulu (County), fees for utility (electric, water, etc.) and other fees associated with the subdivision of Lot No. 30.
- 2. To approve the amendment of Lease No. 2907, to amend the lease title and Lessor's name, to reflect the subdivision of Lot No. 30, updating the property description, incorporate the currently used terms, covenants, and conditions in the lease, and extend the lease term to an aggregate term of 199 years.
- 3. To stipulate that Jacob, Jr. shall provide either an approval letter from Wells Fargo Bank, allowing the amendments to Lease No. 2907 <u>OR</u> proof that the outstanding mortgage dated September 12, 2007, is paid in full, by **February 19**, **2022**, otherwise this approval will be automatically revoked.

- 4. To approve the transfer of Lot No. 30-B, under Lease No. 2907, from Jacob, Jr. to his son, Jacob J. Ku, III (Jacob, III).
- 5. To approve the creation of newly designated Residential Lease No. 2907-A, demising Lot No. 30-B.
- 6. The above are subject to the completion of the survey work done by a licensed surveyor, including but not limited to the surveying and staking of boundary corners of the lots, submitting the required number of final subdivision maps recorded with the State of Hawaii Bureau of Conveyances to the County, preparing and submitting the legal description of the lots to the Department of Hawaiian Home Lands (Department), applying to the County for subdivision approval, obtaining the tax map keys for the Lots, and final subdivision approval by the County of Honolulu.

DISCUSSION

Department of Hawaiian Home Lands Residential Lease No. 2907, Lot No. 30, located in Nanakuli, Oahu (Lease), was transferred to Jacob, Jr. by way of Transfer Through Successorship instrument dated April 12, 2006.

Jacob, Jr. is requesting the approval to subdivide his lot into two lots and to transfer the newly created lot to Jacob, III. Jacob, III, has been deemed to be of at least 50% Hawaiian ancestry and is therefore qualified to receive a portion of the lot. Once the lot is subdivided, Jacob, III, will receive Lot No. 30-B, under newly created Lease No. 2907-A, and Jacob, Jr. will retain Lot No. 30-A, under Lease No. 2907.

Jacob, III, has submitted a prequalification letter from Security National Mortgage Company in the amount of \$386,000.00, for the construction of a new home.

Section 10-3-38 of the Administrative Rules (Rules) states that, "A lessee of a residential lot, with approval of the commission, may subdivide and transfer a portion of the lot for the remaining term of the lease to any individual who is native Hawaiian and is at least 18 years old; provided that after the transfer, each lot conforms to County zoning standards. The department shall not be required to finance the construction of the house on the transferred portion." The Rules also state, "The Department shall not be required to pay for any costs incurred in the processing and obtaining of the subdivision." Furthermore,

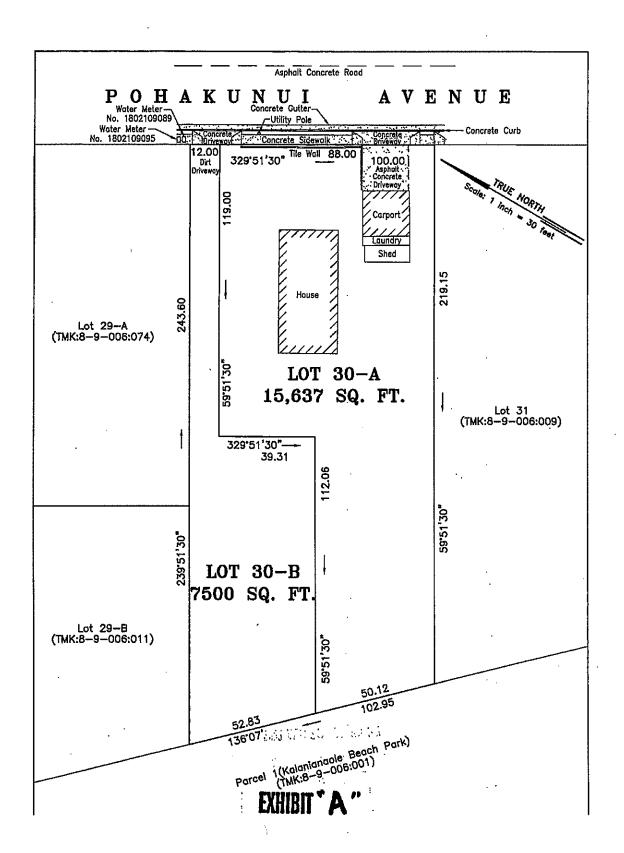
ITEM NO. D-11

Section 208(5) of the Hawaiian Homes Commission Act of 1920, as amended, states in part, "The lessee may transfer the lessee's interest in the tract to the following qualified relatives of the lessee who are at least one-quarter Hawaiian: husband, wife, child, or grandchild."

Attached is "Exhibit A" illustrating the two lots. The existing home is located on Lot No. 30-A, which is to be retained by Jacob, Jr.

There is an outstanding mortgage with Wells Fargo Bank dated September 12, 2007, with an original balance of \$142,450.00. The real property taxes and the lease rent are paid current.

The Department recommends a conditional approval, subject to written confirmation from Wells Fargo Bank allowing the Department to amend the Lease without jeopardizing the Federal Housing Administration mortgage insurance.



<u>SB-261-SD-2</u> Submitted on: 3/13/2023 12:52:46 PM

Testimony for JHA on 3/14/2023 2:00:00 PM

Submitted By	Organization	Testifier Position	Testify
Dana Keawe	Individual	Support	Written Testimony Only

Comments:

Support